A Salt Marsh Advancement Zone Assessment of Stratford, Connecticut





Front cover image: Open space and unprotected parcels critical to the conservation of marsh advancement corridors in Stratford; from the accompanying Comprehensive Map Book of Stratford, Connecticut.

Table of Contents

Introduction	
Suitable vs. Unsuitable Advancement	3
Marsh Advancement vs. Wetland Extent	3
Planning for the Future	3
Total Marsh Advancement	4
Marsh Advancement in Open Space Parcels	
Total Advancement in Open Space Parcels	4
Suitable Open Space Advancement by Owner	5
Suitable Open Space Advancement by Parcel	5
Marsh Advancement in All Parcels	7
Total Advancement in All Parcels (OS vs. Non-OS)	7
Suitable Advancement by Parcel	3
Appendix – Map Book	9

Recommended Citation:

Ryan, A. and A. W. Whelchel. 2014. A Salt Marsh Advancement Zone Assessment of Stratford, Connecticut. The Nature Conservancy, Coastal Resilience Program. Publication Series #1-F, New Haven, Connecticut.

ACKNOWLEDGEMENTS:

This effort was made possible through partial funding by the Horizon Foundation, Anne S. Richardson Fund, Vervane Foundation, and the McCance Foundation Trust.

Introduction

In 2006. The Nature Conservancy established the Coastal Resilience Program (www.coastalresilience.org) that provides tools and a solution framework to reduce the ecological and socio-economic risk of hazards and comprehensively improve community resilience. The Program focuses on helping decision-makers explore locally relevant, downscaled, flooding scenarios from sealevel rise and/or storm surge, analyze the potential ecological, social and economic impacts of each scenario at a local, regional, and state scale, and facilitate solutions to address these issues. Since 2006, The Nature Conservancy has assisted many coastal and inland communities in Connecticut by providing this critical information and a comprehensive, community-based process that improves overall resilience and sustainability.

There is a universal recognition by coastal and inland communities in Connecticut and elsewhere that natural infrastructure – wetlands and forests - is a cost effective, long-term part of the solution to help protect people, infrastructure and natural systems from extreme weather and climatic change. Fortunately, our state has a remarkable diversity and abundance of natural resources that provide habitat for wildlife and fisheries, enhance the aesthetics and quality of life for residents, and, of course, defend the shoreline and rivers against storm surge, inland flooding, and sea level rise. The presence of natural resources across the state - in particular salt marsh, beaches/dunes, forested headwaters, and river floodplains – is the result of previous recognition and commitment to long-term conservation and the requisite balance with socio-economic growth. In order to maintain these natural resources it will require 1) routine and on-going management activities as well as the restoration of degraded areas, 2) forward-looking planning to accommodate changes in habitat composition and location due to climatic change and 3) enforcement, modification and/or development of new land use policies and growth strategies. Opportunities also exist to account for and integrate the services or co-benefits provided by natural infrastructure via new development, redevelopment, or realignment activities. Economically important services/co-benefits from natural infrastructure include wave attenuation, improved water storage and filtering of pollutants from surface runoff, erosion control, and improved aesthetics and desirable public amenities. Taken in total, the immediate and longer-term management of natural infrastructure by the state, towns, private property owners, non-profit organizations, and others will help to reduce hazard risk and improve resilience across Connecticut.

While longer-term changes in temperature and precipitation patterns will alter the species composition and type of habitats in a given location, the more immediate implication is the upslope advancement of habitats such as salt marsh in response to continued sea level rise. Sea level rise and the impacts of flooding have and will continue to alter the presence and abundance of natural resources in Connecticut. One of the most noticeable changes is occurring at the shoreline's edge where salt marsh is in the process of advancing upslope into areas now considered uplands. In order to clearly identify where this will occur along Stratford's shoreline, The Nature Conservancy presents the following report to assist with future planning for natural resources in the context of overall risk reduction and resiliency improvement for the community. Ultimately, it is our hope that this report will serve to inform the community about future marsh advancement locations, current land use of those locations and which parcels are critical to ensure the persistence of natural resources in Stratford longer term.

The Salt Marsh Advancement Model used in this analysis was co-developed by The Nature Conservancy and the University of Connecticut's Department of Natural Resources Management and Engineering. A full discussion of the Model and underlying methodology is beyond the scope of this report, but a few important details are needed to put the following analysis into context and define how to use the results for planning and implementation.

Suitable vs. Unsuitable Advancement

In the following figures and tables suitable advancement areas are abbreviated as "Yes" and unsuitable areas are abbreviated as "No". Suitable areas are classified based on the current land cover type - "forest" or "agrigrass" - and as such are expected to convert to salt marsh as hydrologic conditions change due to sea level rise, in the absence of further land use conversion. Land cover types classified as "urban" (i.e. roads, buildings, parking lots, etc...) are considered to be unsuitable for salt marsh advancement at this time. Though much of our analysis is grouped by parcel ID and associated characteristics, these classifications – suitable and unsuitable – exist independent of the parcel boundaries. In other words, a given residential parcel can have both suitable (lawn) and unsuitable (building footprint) advancement areas.

Marsh Advancement vs. Wetland Extent

There is a key distinction in this report between the current wetland extent in a municipality and the marsh advancement areas analyzed herein. Marsh advancement areas include only the future projected wetland extent clipped to current upland land cover. Therefore, no assumption should be made about net gain or loss of current wetland extent based on this advancement area analysis. Another key consideration is that in some cases the identified advancement area will include land that converts to wetlands and subsequently to open-water over time. This further demonstrates that net change in both existing and future wetland extent should not be inferred from our analysis.

Planning for the Future

The advancement and eventual establishment of coastal marshes will occur over the course of several decades and as such our analysis extends out to the 2080s. The rate of change is slow and decadal, yet inevitable. There is an abundance of existing property, infrastructure and natural infrastructure assets clustered along the Connecticut coast and communities will need to formulate growth and realignment plans well in advance of the 2080s scenario presented here. The following data analysis and associated map book (Appendix) can assist with a resilient transition through the presentation of marsh advancement areas and an accounting of the projected changes to coastal property.

Total Marsh Advancement

The full extent of marsh advancement in Stratford by the 2080s is projected to be 2,383.5 acres, with 1,278.1.9 acres (53.6%) having suitable (Yes) land cover for wetland advancement. The other 1,105.4 acres (46.4%) are currently occupied by built structures and associated infrastructure and are unsuitable for marsh advancement (No), currently.

Total Marsh Advancement by		
2080s		
		Percent
Marsh Adv	Acres	(%)
Yes	1,278.1	53.6
No	1,105.4	46.4
Total	2,383.5	100.0

Marsh Advancement in Open Space Parcels

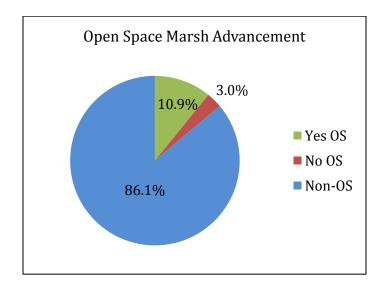
Open space (OS) properties are a critical component of long-term community resilience because they currently have little to no development and are the most likely areas to remain undeveloped through the 2080s. The recognition of their role in future wetland extent and improved resilience in Stratford is vital for strategic land management, economic development, and planning.

Total Advancement in Open Space Parcels

The following three categories are considered in this section:

- Yes OS: Areas of open space suitable for marsh advancement
- No OS: Areas of open space unsuitable for marsh advancement
- Non-OS: Unprotected areas both suitable and unsuitable for marsh advancement

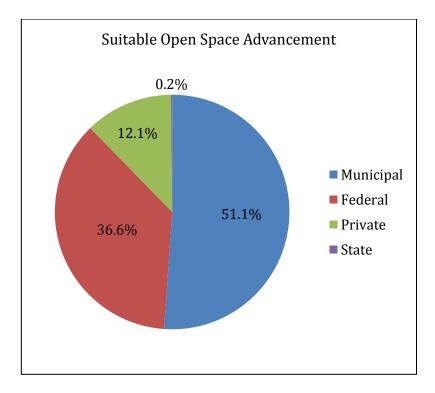
Stratford's open space parcels contain 330.4 acres of total marsh advancement area with 259 acres (11%) having a land cover suitable for future wetlands (Yes OS). Further analysis of the 2,053.1 acres of unprotected parcels (Non-OS) can be found in the following "Marsh Advancement in All Parcels" section.



Open Space M	larsh Advancement
OS type	Acres
Yes OS	259.0
No OS	71.4
Non-OS	2,053.1
Total	2,383.5

Suitable Open Space Advancement by Owner

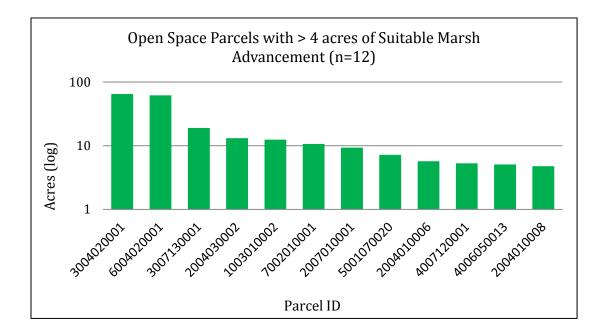
A closer look at Stratford's protected suitable open space reveals that municipal properties make up the greatest share of open space with suitable advancement with 132.3 acres, or 51.1%, in Stratford (10.4% of the total suitable advancement area (1,278.1 acres)). Federally-owned properties also contribute a significant portion of open space advancement, providing 36.6% of the suitable marsh advancement area (94.8 acres). Private properties account for 12% of open space with suitable marsh advancement area (31.5 acres) and the state of Connecticut owns the smallest share with less than 1 acre.



Suitable Open Space Advancement			
Owner type	Acres	Total "yes" OS (%)	Total "yes" adv (%)
Municipal	132.3	51.1	10.4
Federal	94.8	36.6	7.4
Private	31.5	12.1	2.5
State	0.4	0.2	0.03
Total	313.8	100.0	34.0

Suitable Open Space Advancement by Parcel

Stratford has 60 open space parcels that intersect the full extent of marsh advancement by the 2080s. There are 12 open space parcels that each provides more than 4 acres of marsh advancement zone with a total aggregate of 219.2 acres. The parcel that provides the most marsh advancement area is the US Fish and Wildlife Service Great Meadows property (64.8 acres) followed by the town-owned Short Beach Park (61.8 acres). Together these two parcels make up almost half of all marsh advancement zones on open space parcels.



Open Space Parcels with > 4 acres of Suitable Marsh]		
		Advanceme	nt		
Parcel ID	Acres	Total "yes" OS (%)	Total "yes" adv (%)	Owner	Map Book Page #
3004020001	64.8	25.0	5.1	Federal	7
6004020001	61.8	23.9	4.8	Municipal	7
3007130001	19.0	7.3	1.5	Municipal	7
2004030002	13.1	5.1	1.0	Federal	7
1003010002	12.5	4.8	1.0	Municipal	7
7002010001	10.6	4.1	0.8	Private	7
2007010001	9.3	3.6	0.7	Private	7
5001070020	7.2	2.8	0.6	Private	7
2004010006	5.7	2.2	0.5	Federal	7
4007120001	5.3	2.0	0.4	Municipal	7
4006050013	5.1	2.0	0.4	Municipal	7
2004010008	4.8	1.8	0.4	Federal	7
Total	219.2	84.6	17.1		

Marsh Advancement in All Parcels

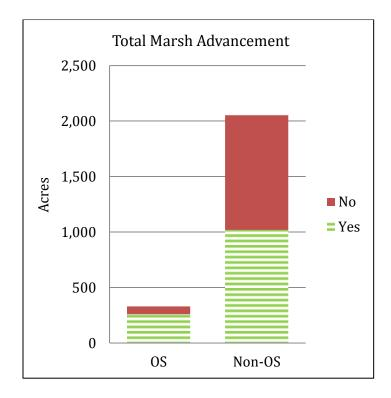
This section incorporates all parcels into the analysis of suitable marsh advancement. These results help put the open space analysis into perspective, as well as identify important unprotected parcels in Stratford's marsh advancement landscape.

Total Advancement in All Parcels (OS vs. Non-OS)

Stratford's existing open space parcels are made up of federal and state open space properties, municipal parks and athletic fields, municipal open space areas, properties with conservation easements, public schools, cemeteries, and golf courses. This section provides an analysis of suitable areas for marsh advancement on these open space parcels versus all other parcels. These two types of parcels are designated as:

- 'OS' for open space parcels
- 'Non-OS' for all other parcels

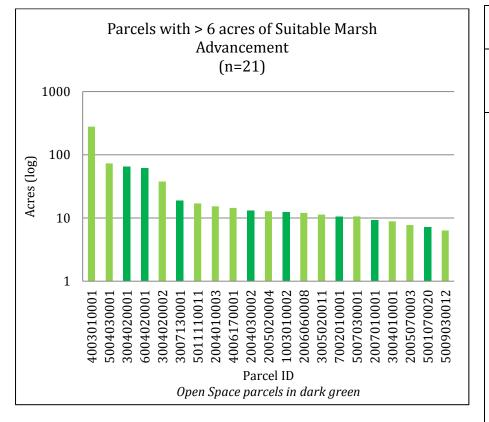
Open space parcels contain 259.0 acres of suitable marsh advancement. The remaining 1,019.1 acres of land suitable for marsh advancement are unprotected and generally occur on residential, commercial or industrial properties. The unprotected suitable areas will receive nearly fourfold the marsh advancement by the 2080s. This information has two important implications for future planning: 1) today's unprotected properties will play a vital role in maintaining Stratford's wetland resources in the future, and 2) a large amount of current development (1,034.0 acres) will be in direct conflict with rising sea levels and advancing marshes.



Total Marsh Advancement				
Parcel type Yes No Total				
OS	259.0	71.4	330.4	
Non-OS	1,019.1	1,034.0	2,053.1	
Total	1,278.1	1,105.4	2,383.5	

Suitable Advancement by Parcel

There are 2,226 parcels in Stratford that provide areas of suitable marsh advancement area, but only 21 parcels offer suitable areas greater than 6 acres. This small subset provides 705.3 acres of marsh advancement zone, or over half of the overall total. The specific parcels can be viewed via the corresponding Map Book pages (Appendix) indicated in the table below.



Parcels with Suitable Mars			
Parcel ID	Acres	Total yes adv (%)	Map Book Page #
4003010001	279.2	21.8	5,7,17,27
5004030001	73.3	5.7	5,7,17,27
3004020001	64.8	5.1	7
6004020001	61.8	4.8	7
3004020002	37.8	3.0	5,7,16,26
3007130001	19.0	1.5	7
5011110011	17.1	1.3	5,7,13,23
2004010003	15.4	1.2	5,7,16,26
4006170001	14.5	1.1	5,7,15,25
2004030002	13.1	1.0	7
2005020004	12.8	1.0	5,7,14,24
1003010002	12.5	1.0	7
2006060008	12.0	0.9	5,7,14,24
3005020011	11.3	0.9	5,7,14,24
7002010001	10.6	0.8	5,7,18,28
5007030001	10.6	0.8	5,7,15,25
2007010001	9.3	0.7	7
3004010001	8.9	0.7	5,7,16,26
2005070003	7.7	0.6	5,7,14,24
5001070020	7.2	0.6	7
5009030012	6.4	0.5	5,7,13,23
Total	705.3	55.2	

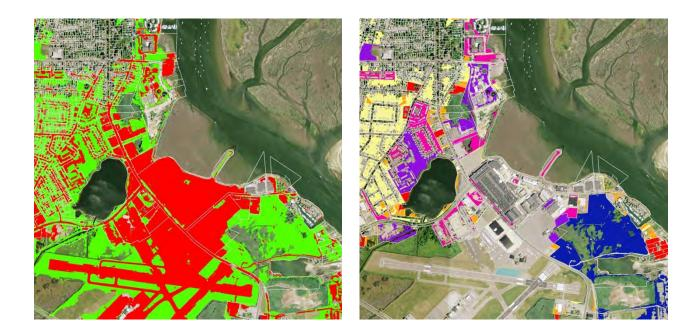
Appendix – Map Book

Please consult your Marsh Advancement Resource Disc for the complete dataset of suitable and unsuitable advancement per parcel.



Comprehensive Map Book

of Stratford, Connecticut





This page intentionally left blank

-- Table of Contents --

Overview Maps

Marsh Advancement	2
Unprotected Parcels	4
Critical Parcels	6

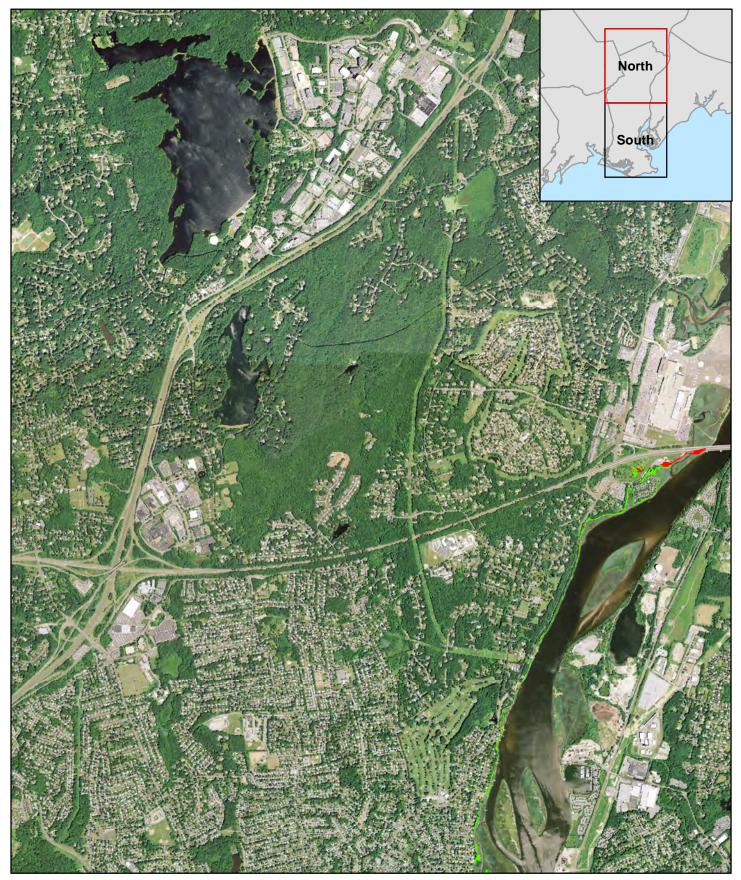
Inset Maps

Unprotected Parcels	9
Advancement per Parcel	19

Marsh Advancement by the 2080s Town of Stratford, CT Marsh Advancement - North



0.5 1 1.5 Miles



Marsh Advancement by the 2080s Town of Stratford, CT Marsh Advancement - South

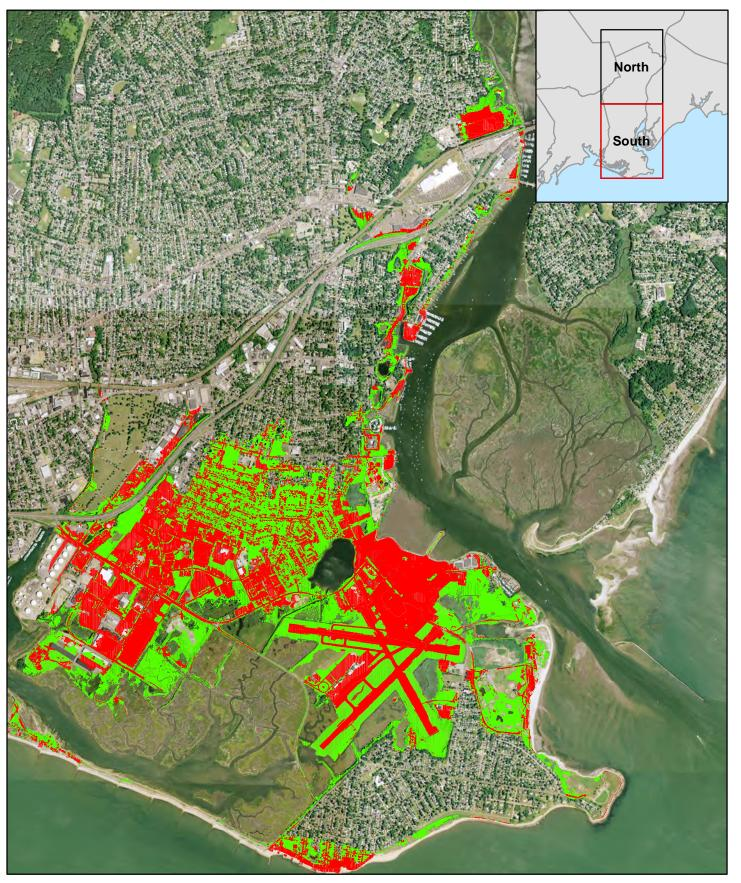
1.5 **D** Miles

0.5




Marsh Advancement by 2080s
Developed Land Cover

Forest, Grass, Ag Land Cover

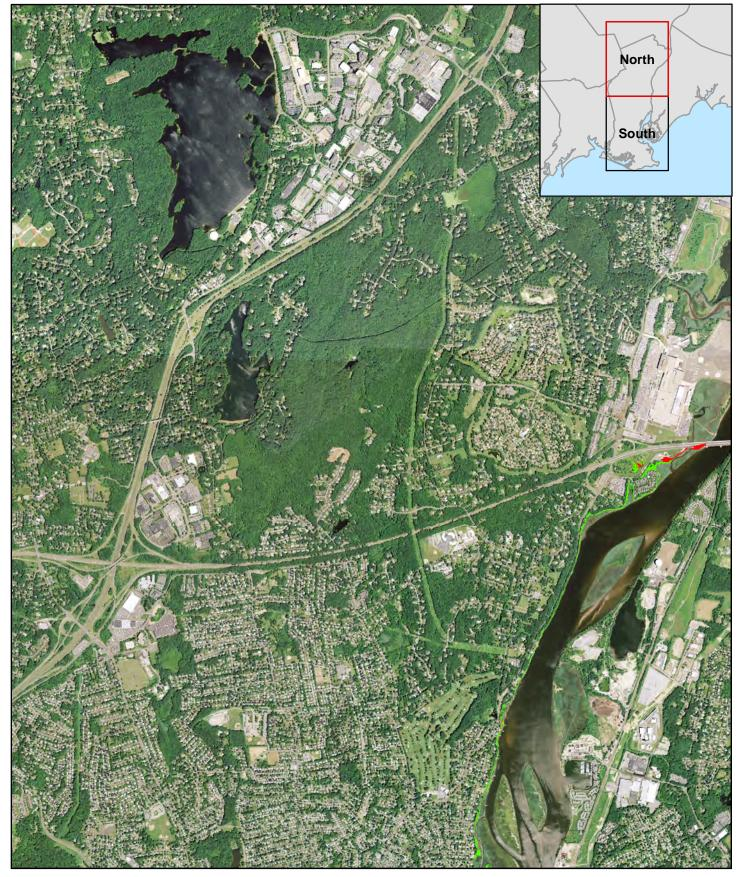


Marsh Advancement by the 2080s Town of Stratford, CT

Unprotected Parcels - North




Note: Only Non-OS parcels with > 6 acres of suitable advancement are shown.



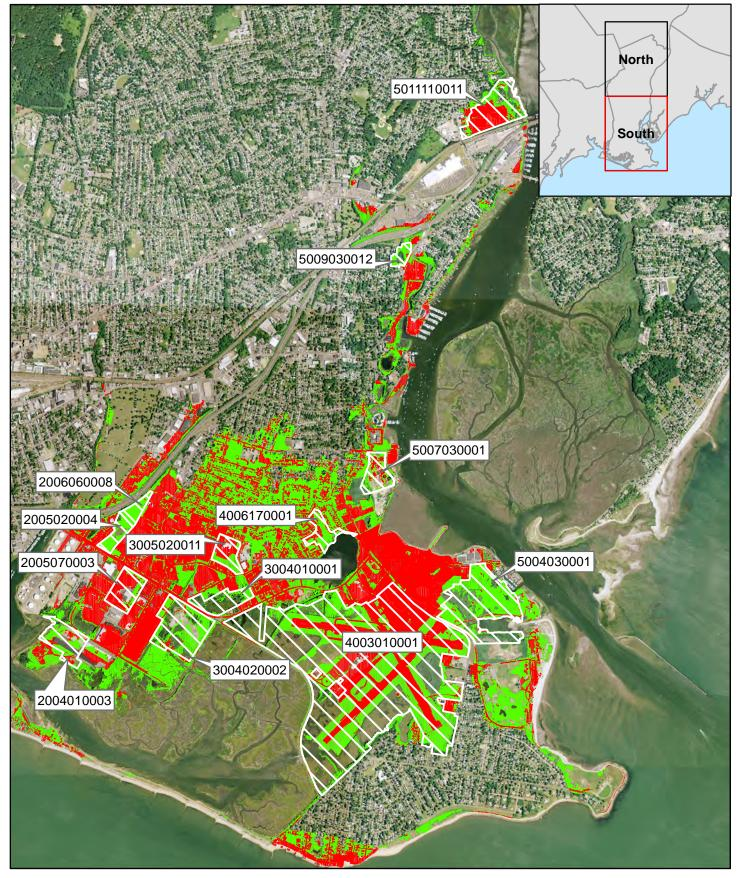
Marsh Advancement by the 2080s Town of Stratford, CT

Miles

Unprotected Parcels - South



Note: Only Non-OS parcels with > 6 acres of suitable advancement are shown.



Marsh Advancement by the 2080s Town of Stratford, CT

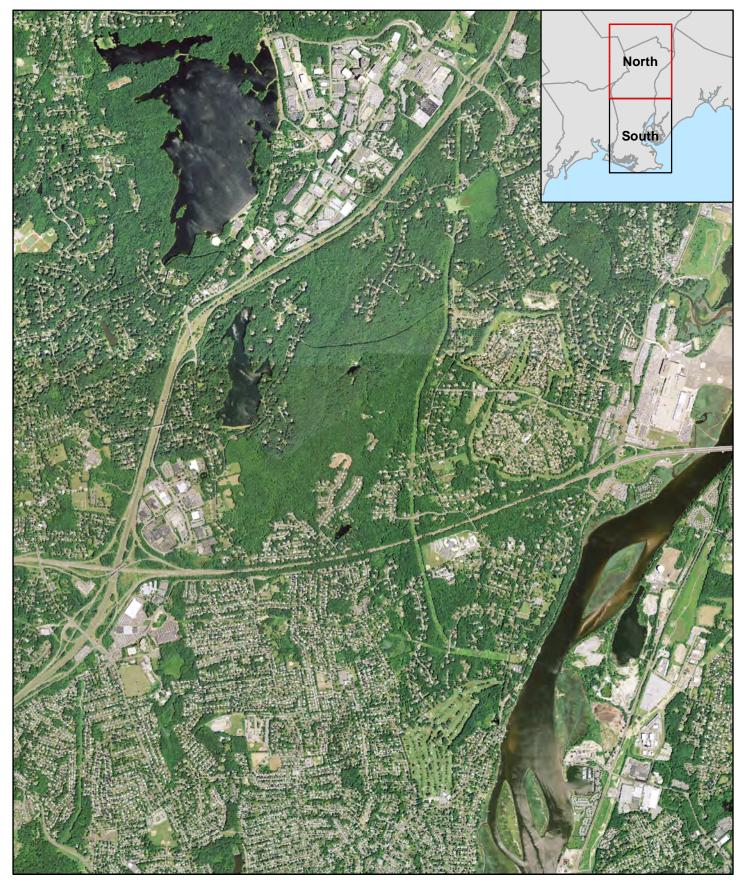
Miles

Critical Parcels - North

Note: Only Non-OS parcels with > 6 acres of suitable advancement and OS parcels with > 4 acres of suitable advancement are shown.

Parcels

Unprotected Non-OS
Protected OS



Ν

Marsh Advancement by the 2080s

Miles

Town of Stratford, CT

Critical Parcels - South

N

Note: Only Non-OS parcels with > 6 acres of suitable advancement and OS parcels with > 4 acres of suitable advancement are shown.

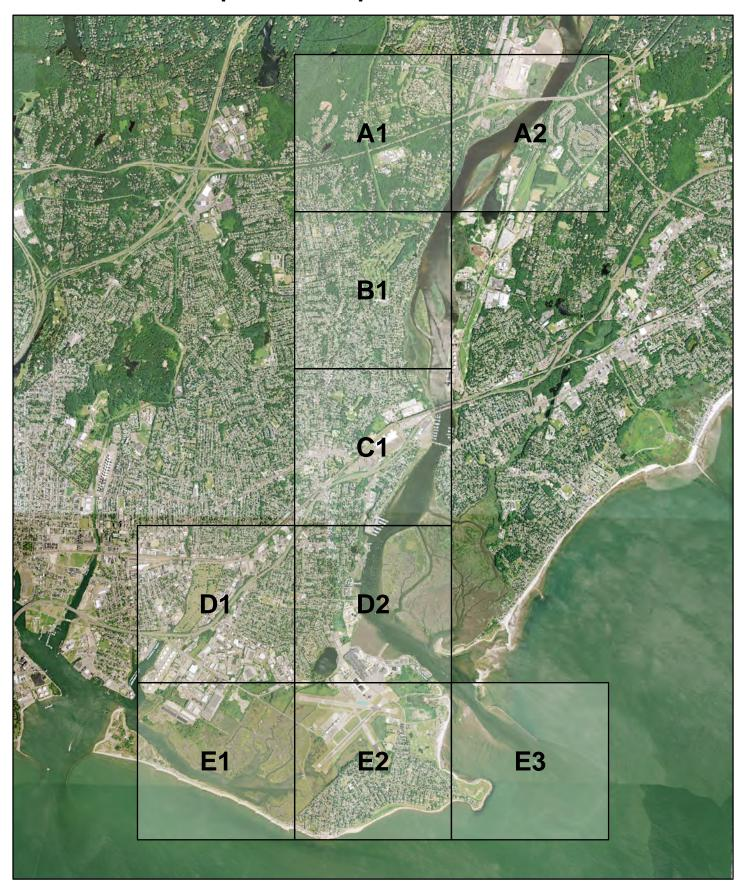
Parcels


Unprotected Non-OS Protected OS



This page intentionally left blank

Marsh Advancement by the 2080s Town of Stratford, CT Map Index - Unprotected Parcels





see page 12

Marsh Advancement by the 2080s

Town of Stratford, CT

Unprotected Parcels - Map A1

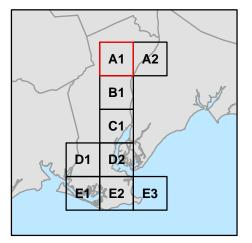
Parcels

Unprotected Non-OS

Marsh Advancement



Note: Only Non-OS parcels with > 6 acres of suitable marsh advancement are shown.





Marsh Advancement by the 2080s

Town of Stratford, CT

Unprotected Parcels - Map A2

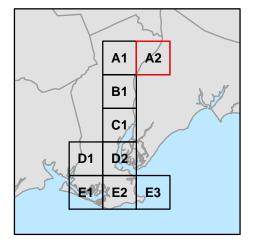
Parcels

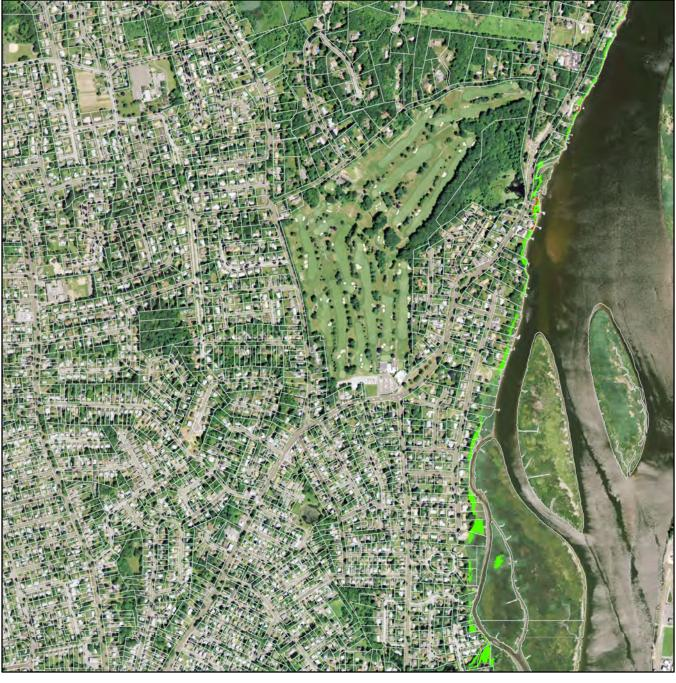
Unprotected Non-OS

Marsh Advancement



Note: Only Non-OS parcels with > 6 acres of suitable marsh advancement are shown.





see page 13

Marsh Advancement by the 2080s

Town of Stratford, CT

Unprotected Parcels - Map B1

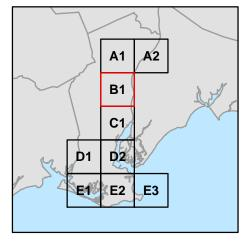
Parcels

Unprotected Non-OS

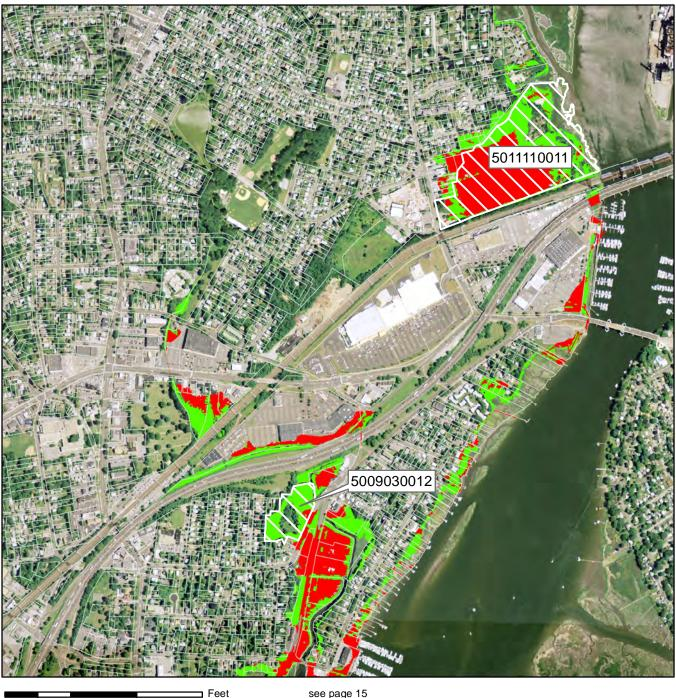
Marsh Advancement



Note: Only Non-OS parcels with > 6 acres of suitable marsh advancement are shown.



see page 12



500 1,000 2,000 3,000 0

see page 15

Marsh Advancement by the 2080s

Town of Stratford, CT

Unprotected Parcels - Map C1

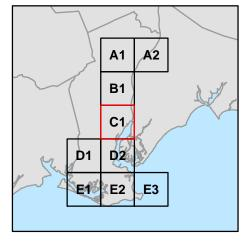
Parcels

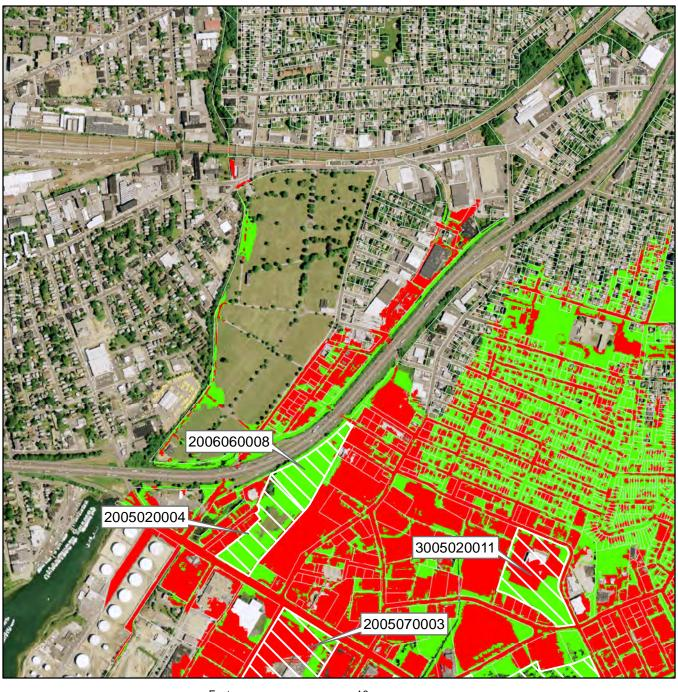
Unprotected Non-OS

Marsh Advancement



Note: Only Non-OS parcels with > 6 acres of suitable marsh advancement are shown.





see page 15

Feet 0 500 1,000 2,000 3,000

see page 16

Marsh Advancement by the 2080s

Town of Stratford, CT

Unprotected Parcels - Map D1

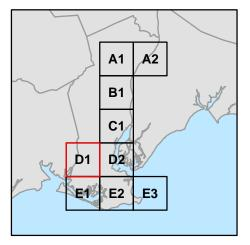
Ρ	ar	Ce	el	S

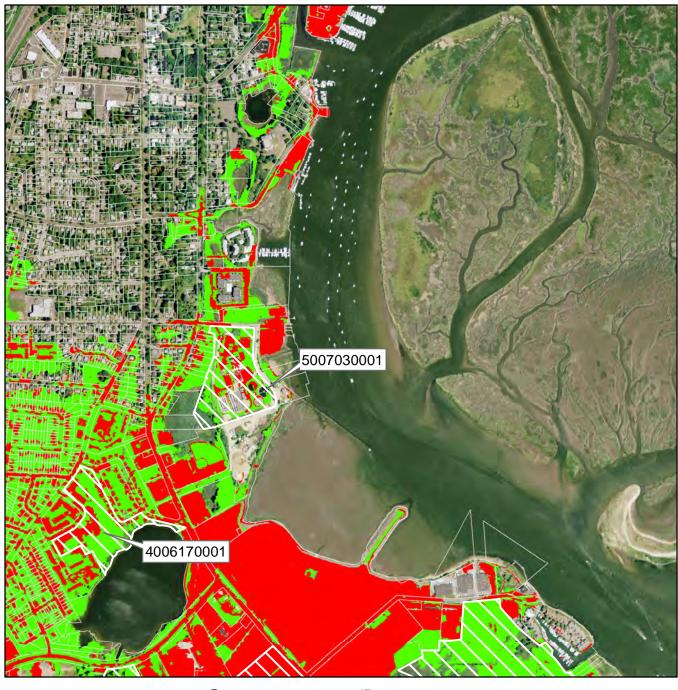
Unprotected Non-OS

Marsh Advancement

Developed Land Cover Forest, Grass, Ag Land Cover W S E

Note: Only Non-OS parcels with > 6 acres of suitable marsh advancement are shown.





0 500 1,000 2,000

_____ Feet 3,000 see page 17

Marsh Advancement by the 2080s

Town of Stratford, CT

Unprotected Parcels - Map D2

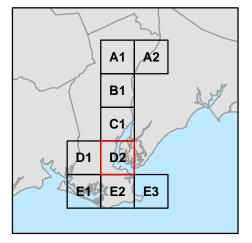
Par	cels

Unprotected Non-OS

Marsh Advancement



Note: Only Non-OS parcels with > 6 acres of suitable marsh advancement are shown.







0 500 1,000 2,000 3,000

Marsh Advancement by the 2080s

Town of Stratford, CT

Unprotected Parcels - Map E1

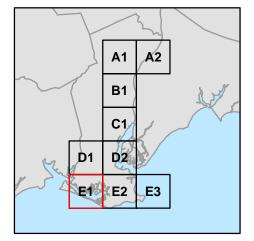
Parcels

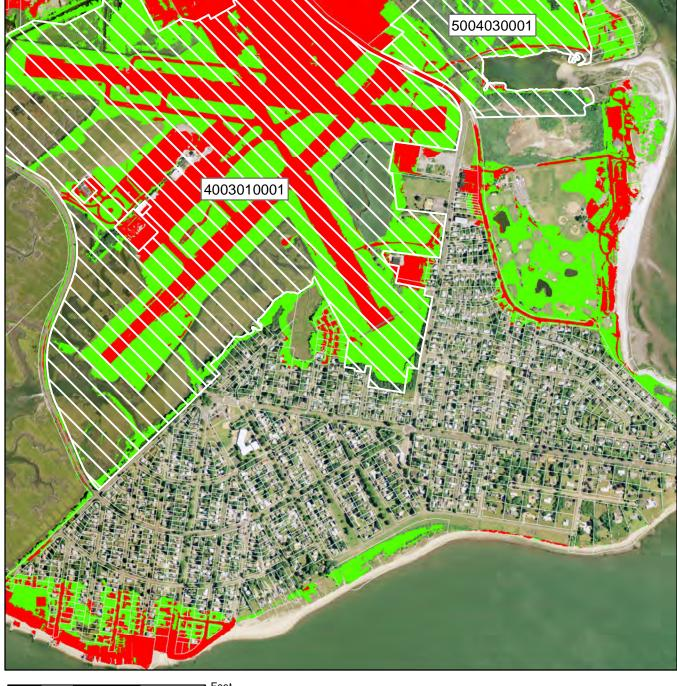
Unprotected Non-OS

Marsh Advancement



Note: Only Non-OS parcels with > 6 acres of suitable marsh advancement are shown.





 Feet

 0
 500
 1,000
 2,000
 3,000

Marsh Advancement by the 2080s

Town of Stratford, CT

Unprotected Parcels - Map E2

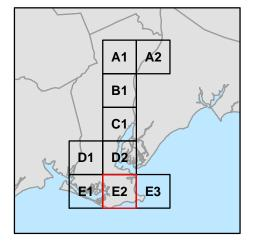
Parcels


Unprotected Non-OS

Marsh Advancement



Note: Only Non-OS parcels with > 6 acres of suitable marsh advancement are shown.





Marsh Advancement by the 2080s

Town of Stratford, CT

Unprotected Parcels - Map E3

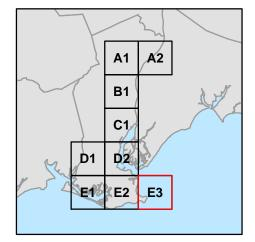
Parcels

Unprotected Non-OS

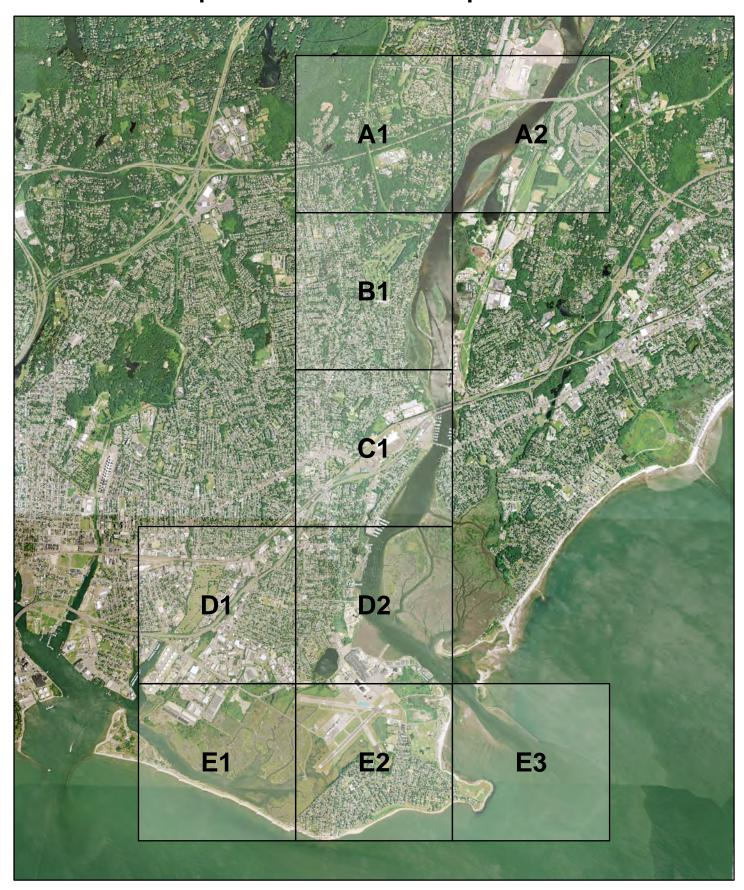
Marsh Advancement

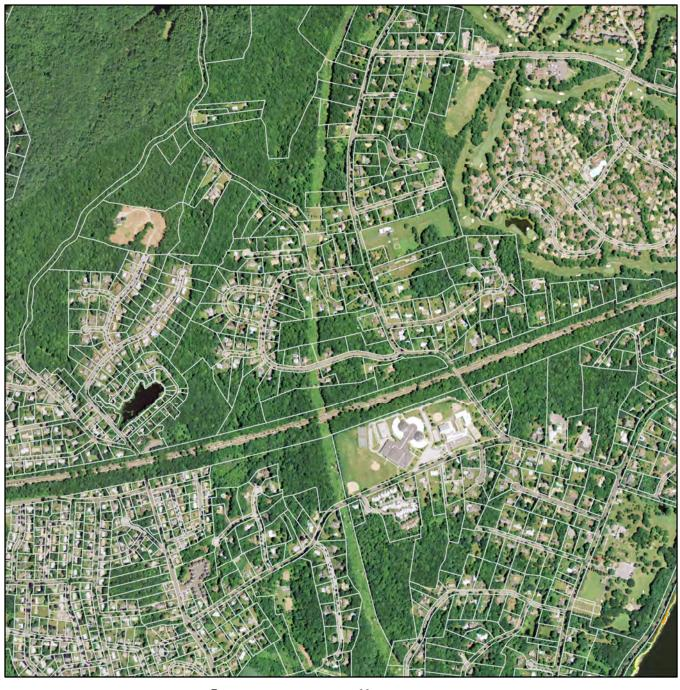


Note: Only Non-OS parcels with > 6 acres of suitable marsh advancement are shown.



Marsh Advancement by the 2080s Town of Stratford, CT Map Index - Advancement per Parcel






see page 22

Marsh Advancement by the 2080s

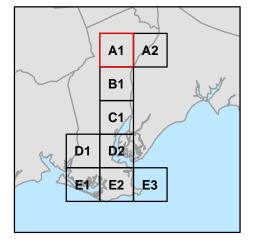
Town of Stratford, CT

Advancement per Parcel - Map A1





Note: Only Non-OS parcels with > 6 acres of suitable marsh advancement are shown.





 Feet

 0
 500
 1,000
 2,000
 3,000

Marsh Advancement by the 2080s

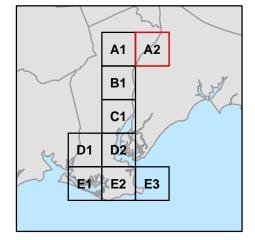
Town of Stratford, CT


Advancement per Parcel - Map A2

Are	a of Suitable Advancement
	< 0.5 acres
	0.5 - 1
	1 - 2
	2 - 5
	5 - 20
	> 20 acres



Note: Only Non-OS parcels with > 6 acres of suitable marsh advancement are shown.





 Feet

 0
 500
 1,000
 2,000
 3,000

see page 23

Marsh Advancement by the 2080s

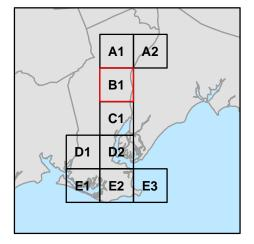
Town of Stratford, CT

Advancement per Parcel - Map B1

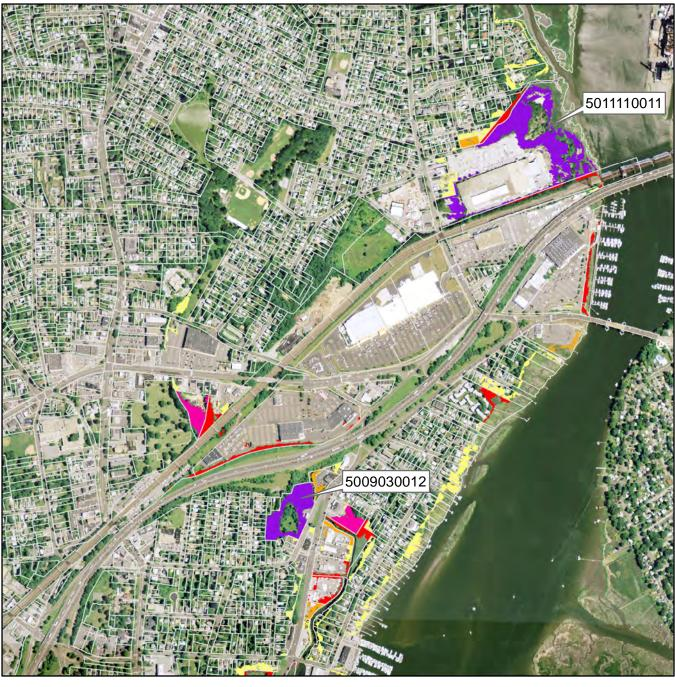
Area of Suitable Advancement		
	< 0.5 acres	
	0.5 - 1	
	1 - 2	
	2 - 5	
	5 - 20	
	> 20 acres	



Note: Only Non-OS parcels with > 6 acres of suitable marsh advancement are shown.



see page 22




Feet 0 500 1,000 2,000 3,000

see page 25

Marsh Advancement by the 2080s

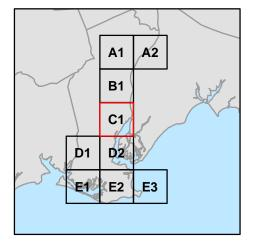
Town of Stratford, CT

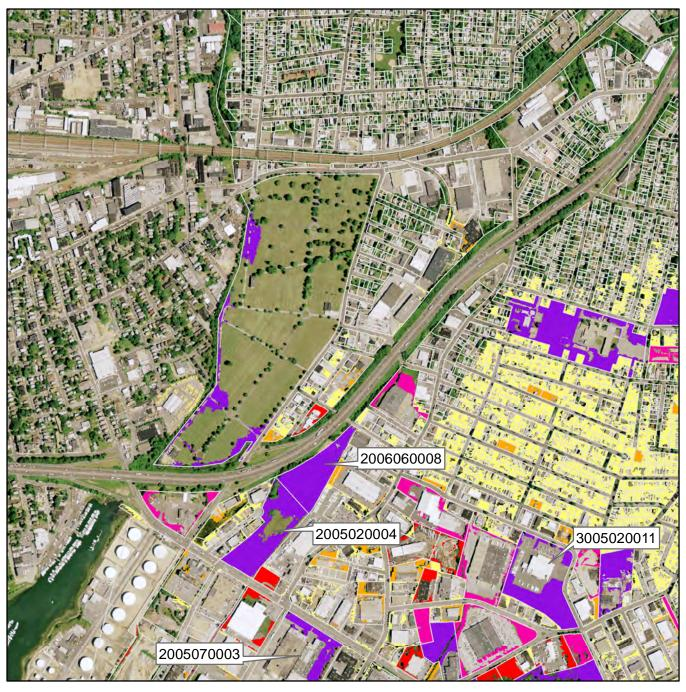
Advancement per Parcel - Map C1





Note: Only Non-OS parcels with > 6 acres of suitable marsh advancement are shown.





 Feet


 0
 500
 1,000
 2,000
 3,000

see page 26

Marsh Advancement by the 2080s

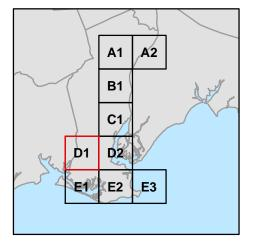
Town of Stratford, CT

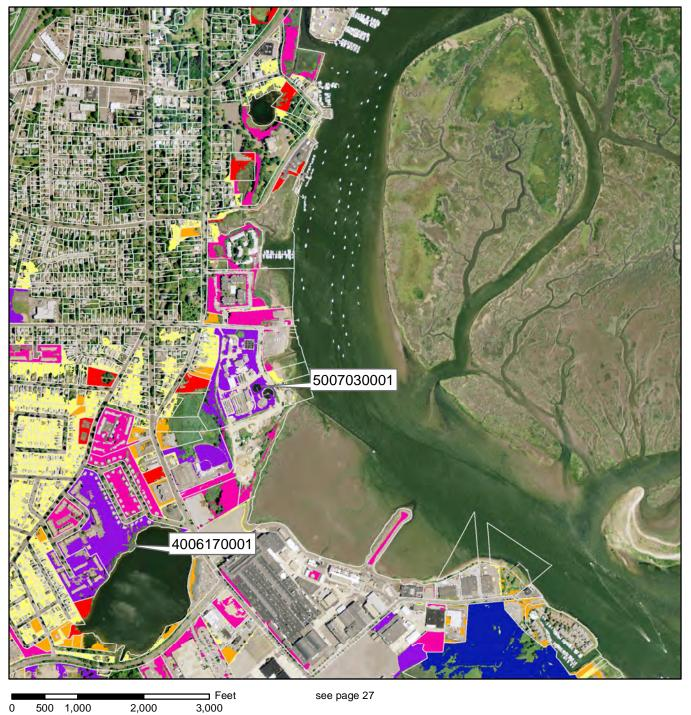
Advancement per Parcel - Map D1





Note: Only Non-OS parcels with > 6 acres of suitable marsh advancement are shown.





Marsh Advancement by the 2080s

Town of Stratford, CT

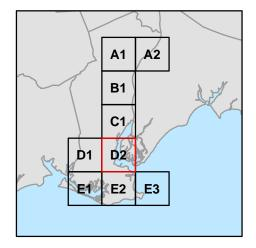
0

Advancement per Parcel - Map D2

Area of Suitable Advancement		
	< 0.5 acres	
	0.5 - 1	
	1 - 2	
	2 - 5	
	5 - 20	
	> 20 acres	



Note: Only Non-OS parcels with > 6 acres of suitable marsh advancement are shown.



see page 24




 Feet

 0
 500
 1,000
 2,000
 3,000

Marsh Advancement by the 2080s

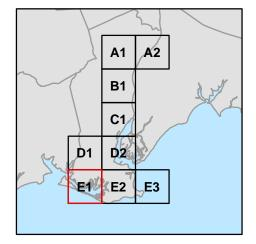
Town of Stratford, CT

Advancement per Parcel - Map E1





Note: Only Non-OS parcels with > 6 acres of suitable marsh advancement are shown.







 Feet

 0
 500
 1,000
 2,000
 3,000

Marsh Advancement by the 2080s

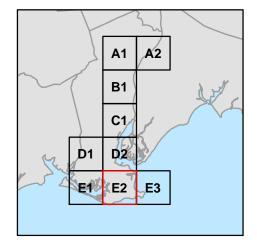
Town of Stratford, CT

Advancement per Parcel - Map E2

Area of Suitable Advancement		
	< 0.5 acres	
	0.5 - 1	
	1 - 2	
	2 - 5	
	5 - 20	
	> 20 acres	



Note: Only Non-OS parcels with > 6 acres of suitable marsh advancement are shown.



see page 28



Marsh Advancement by the 2080s

Town of Stratford, CT

Advancement per Parcel - Map E3

Area of Suitable Advancement		
	< 0.5 acres	
	0.5 - 1	
	1 - 2	
	2 - 5	
	5 - 20	
	> 20 acres	



Note: Only Non-OS parcels with > 6 acres of suitable marsh advancement are shown.

