







Applying State-Of-The-Art Monitoring and Accountability to Green Development

INDONESIA EXPERIENCES

Jurisdictional Approaches to Green Development



A Learning Exchange

The Central Government Program on Emission Reduction

Indonesia has committed to 26-41 percent CO₂ emission reduction target by 2020

"We are devising an energy mix policy including LULUCF (Land Use, Land Use Change, and Forestry) that will reduce our emissions by 26 percent by 2020 from BAU (Business As Usual). With international support, we are confident that we can reduce emissions by as much as 41 percent."



How to achieve that?

- Suspension on all new concessions for conversion of peat and natural forest. → Moratorium map
- Establish a degraded lands database, to facilitate the establishment of economic activity on such lands rather than converted peatland or natural forests. → Indicative Map for utilization of forest in Production Forest
- Enforce existing laws against illegal logging and trade in timber and related forest crimes and set up a special unit to tackle the problem. → Timber Legality Assurance System
- To address land tenure conflicts and compensation claims.
 → Join regulation: MHA, MoF, Public Works and Land Agency.

Moratorium map

- President's Instruction No. 10/2011- No. 6/2013:
 - POSTPONING NEW PERMIT AND IMPROVING GOOD FOREST GOVERNANCE ON PRIMARY NATURAL FOREST AND PEATLANDS.
 - For 2 (two) years and can be extended
 - -With exception for implementation of vital national development, namely: geothermal, oil and gas, electricity, land for rice and sugar cane.

Moratorium map process

Ministry of Forestry





Presidential Delivery Unit

Ministry of Agriculture





BIG

BPN



- Field survey
- Land use planning
- Updated Land cover
- Public participation



National Land Agency

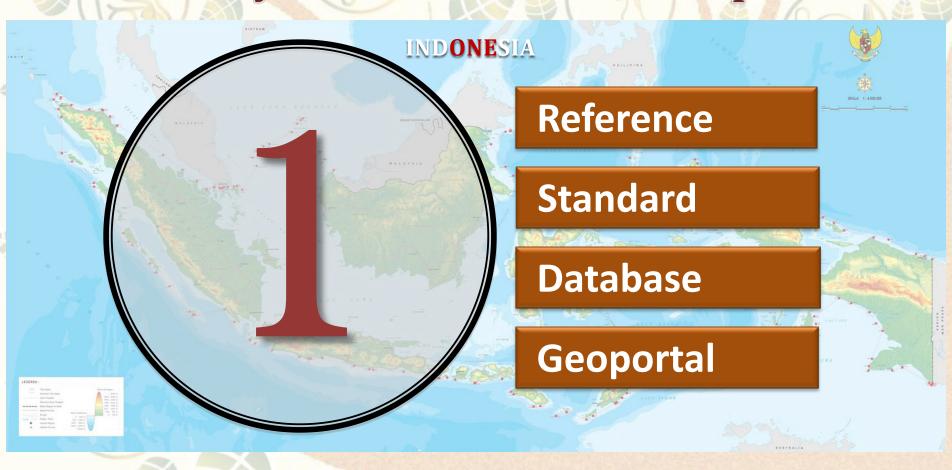




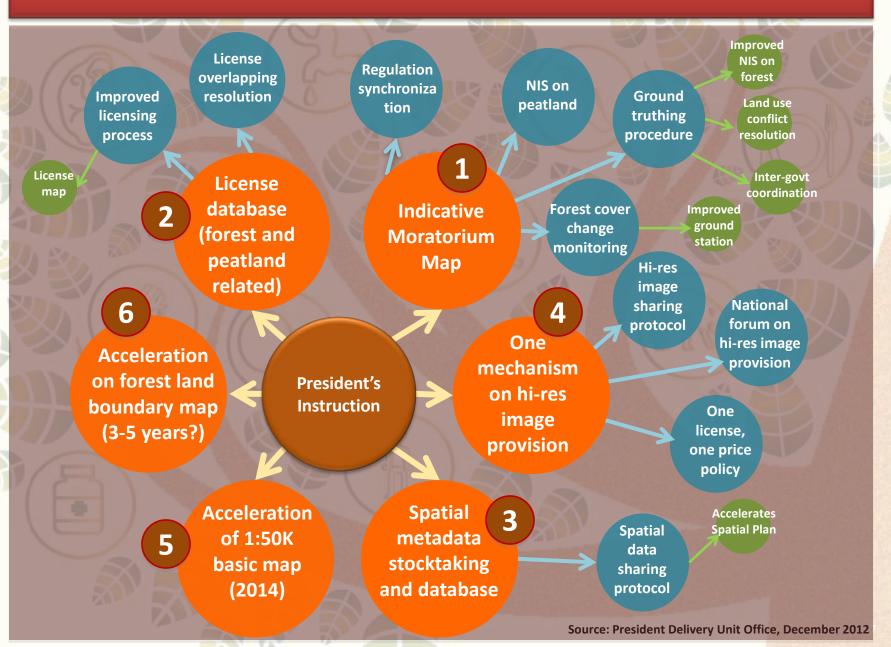


Ministry of Home Affairs

ONE MAP POLICY beyond Moratorium Map

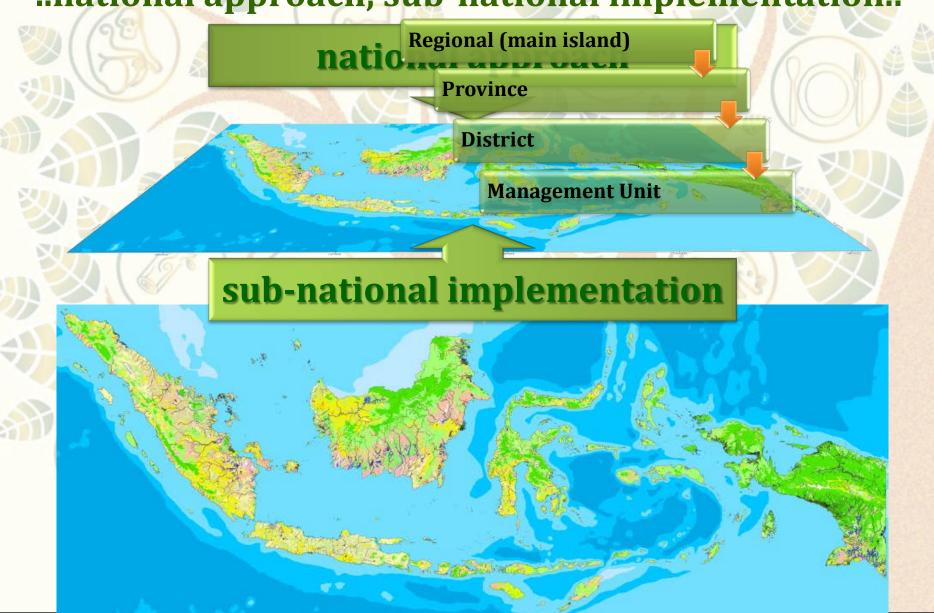


President's Instruction on License Moratorium Accelerates ONE MAP



REDD+ STRATEGY

..national approach, sub-national implementation..



REDD+ Implementation

- All REDD+ activities happen at site level
 ('tapak') which particularly occur at Forest
 Management Unit (FMU).
- Forest Management Unit Development:
 - Establishment of FMU Area
 - Establishment of FMU Institutional
 - Forest Management Planning

FMU-Good forest governance

- Development and improvement of FMU for the entire forest area is a "point of no return", as an effort to increase the 'good forest governance'.
- FMU is at the core of which is a partnership with the community to achieve sustainable forest management with the principle of 'mutual symbiotic'.

Source: **B. Hernowo**, **Bappenas** on Pertemuan Sekretariat Nasional Pembangunan KPH. Jakarta, 05 November 2014.

Forest Management Unit



Adapted from **B. Hernowo, Bappenas** on Pertemuan Sekretariat Nasional Pembangunan KPH Jakarta, 05 November 2014.









THANKYOU

Applying State-Of-The-Art Monitoring and Accountability to Green Development:

INDONESIA EXPERIENCES

Dr. Ir. Ruandha Agung Sugardiman, M.ScSultan Hotel and Residence-Jakarta, 11 November 2014