# SAGINAW BAY WATERSHED CONSERVATION PARTNERSHIP

2016-2020

#### **Application Packet**

#### **Applicant Information:**

Name:	Application Number: (To be assigned by NRCS)		
Address:	NRCS Staff: (For NRCS use only)		
	Application Date:		
	County and State:		
Email:			
Telephone:	Township and Section:		
Crop Advisor Name/Company:	Watershed:		
Crop Advisor Phone/Email:	•		







### SAGINAW BAY WATERSHED CONSERVATION PARTNERSHIP

The Saginaw Bay Watershed Conservation Partnership is a multi-year collaboration of public, private and non-profit partners working together to address excess nutrients and sediment in waterways throughout the Saginaw Bay watershed. As part of the Conservation Partnership, new funding programs have been made available to help implement new conservation practices.

**The Saginaw Bay RCPP** is a new program focusing on delivering conservation to farmers primarily via crop advisors. For more information, visit <a href="http://nature.ly/saginawRCPP">http://nature.ly/saginawRCPP</a>.

The Saginaw Bay Watershed Pay for Performance program (PfP) offers a non-traditional payment structure; participants receive annual payments based on the predicted environmental benefits (reduced sediment runoff or increased groundwater recharge) of the practices being implemented. For more information, visit <a href="https://www.nature.org/saginawbaypfp">www.nature.org/saginawbaypfp</a>.

This application packet is designed to be a guide for first identifying fields that need conservation and then understanding the various funding options (described above). For projects being submitting for RCPP consideration, complete and submit this entire application packet directly to the Natural Resource Conservation Service (NRCS). For projects being submitted to the PfP option, use the contact list found within. To download this application packet in electronic format, go to <a href="https://nature.ly/saginawRCPP">https://nature.ly/saginawRCPP</a>.

#### **Directions:**

NOTE: Before visiting the farm, complete steps 1 and 2.

#### **STEP 1: CHECK FOR ELIGIBILITY**

Identify fields of interest and use the Eligible Watersheds Map (page 3) to determine eligibility and program availability. For county-specific maps, see <a href="http://nature.ly/saginawRCPP">http://nature.ly/saginawRCPP</a>.

#### STEP 2: PRE-SCREEN EACH FIELD

For fields located within an eligible watershed (Step 1), follow the instructions on pages 4-5 to conduct prescreening. Proceed to Steps 3-7 for fields that scored HIGH and MEDIUM during the pre-screening process.



LOW scoring fields may still qualify for the PfP program. PfP incentives are variable and dependent on sediment and groundwater benefits and types of conservation practices being implemented. For information on potential PfP incentives please contact The Nature Conservancy at SaginawBayRCPP@tnc.org.

#### STEP 3: IDENTIFY RESOURCE CONCERNS and CONSERVATION PRACTICES

- A. Complete the Resource Concern Information Collection Form (page 6) for the fields included in this application.
- B. Review eligible practices on page 7-8 with the landowner and recommend practices that address any documented resource concerns on the farm. Please indicate the recommended practices on page 8.

#### **STEP 4: EVALUATE CONSERVATION**

A. Follow the instructions on pages 9-10 to run conservation scenarios, score projects and generate required reports.

#### B. Is there a Conservation Plan?

For the RCPP funding, an applicant must have a Conservation Plan established with NRCS. If the landowner does <u>not</u> have a Conservation Plan, NRCS will provide one once a complete application packet is submitted. Conservation Planning is a free service offered by NRCS. If the landowner is NOT interested in obtaining a Conservation Plan, funding via the PfP may be available.



Federal payments available via RCPP are determined by the current USDA-NRCS fiscal year EQIP payment schedule which can be found at <a href="http://nature.ly/saginawRCPP">http://nature.ly/saginawRCPP</a>. If submitting this project for participation in the PfP program, please contact The Nature Conservancy at <a href="mailto:SaginawBayRCPP@tnc.org">SaginawBayRCPP@tnc.org</a> for information on eligible practices and PfP payment rates.

#### STEP 5: USDA ELIGIBILITY FORMS (RCPP ONLY)

To apply for RCPP, an applicant must first establish or update their farm records at the Farm Services Agency (FSA). To do so, an applicant must submit the following forms to their local FSA office:

- ✓ CCC-933 Average Adjusted Gross Income
- ✓ AD 1026 HEL and Wetland Conservation Certification
- ✓ Proof of ownership or control of the land to be enrolled in the program

(Note: local FSA offices are co-located with local NRCS offices—see "Who to Call" form on page 16.)

Also, if the applicant is an entity, i.e. uses an employer identification number rather than a social security number, and does not already have a federal DUNS number, and/or is not registered with the System for Award Management (SAMS), they will need to do so by following the instructions on page 13 (question 4).

#### STEP 6: NRCS APPLICATION (RCPP ONLY)

Read and complete the required information sections of form *NRCS-CPA-1200* (pages 12-15). The application will not be accepted if farm records have not been established with the USDA-Farm Service Agency, or without signature on the fourth and final page of form *NRCS-CPA-1200* (page 15).

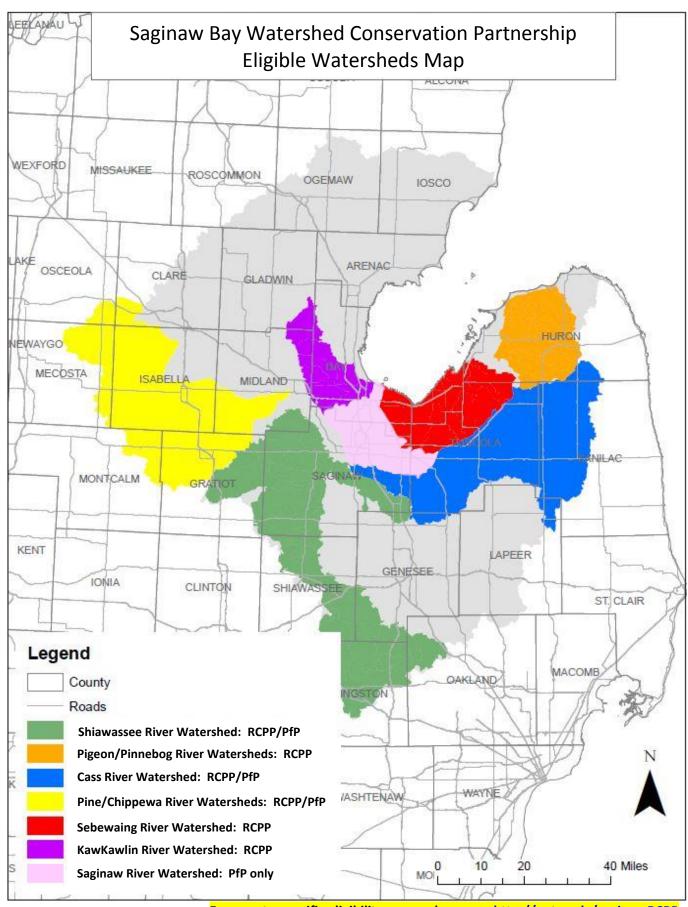
#### STEP 7: SUBMISSION (RCPP ONLY)

Submit the entire completed application and the Great Lakes Watershed Management System (GLWMS) detailed report to appropriate county USDA-NRCS office (locate county office on page 16).



If applicant is unsuccessful in being awarded a contract for conservation funding through RCPP, or enrollment is declined by either party, the project applicant is encouraged to contact The Nature Conservancy at <a href="mailto:SaginawBayRCPP@tnc.org">SaginawBayRCPP@tnc.org</a> for information on potential PfP alternatives.

STEP 1: CHECK FOR ELIGIBILITY



#### STEP 2: PRE-SCREEN EACH FIELD

An applicant's fields must be screened for RCPP eligibility using the GLWMS. To access the GLWMS tool, please visit <a href="www.iwr.msu.edu/glwms">www.iwr.msu.edu/glwms</a>. Pre-screening an individual field in GLWMS should take less than three minutes. If there are many fields (more than 10) please contact Ben Wickerham with The Nature Conservancy (<a href="mailto:benjamin.wickerham@tnc.org">benjamin.wickerham@tnc.org</a>). Ben will assist you in pre-screening large numbers of fields.

Only fields determined to be **HIGH** or **MEDIUM** priority will be considered for RCPP funding at this time. HIGH and MEDIUM priority fields are being targeted for RCPP enrollment because:

- a.) they are located within an eligible watershed,
- b.) they are located in an area where water quality is poor, and/or
- c.) they contain areas at risk for sediment runoff.



LOW scoring fields may still qualify for the PfP program. PfP incentives are variable and dependent on sediment and groundwater benefits and types of conservation practices being implemented. For information on potential PfP incentives please contact The Nature Conservancy at <a href="mailto:SaginawBayRCPP@tnc.org">SaginawBayRCPP@tnc.org</a>

#### NOTE:

- Use the instructions on the following page for guidance on creating a user account and pre-screening fields for RCPP eligibility before proceeding with this application.
- Proceed with this application for only those fields determined to be HIGH or MEDIUM priority.

#### **GLWMS**\* **PRE-SCREENING Instructions**

\*Even though GLWMS can be accessed through any web browser, it is most compatible with the *Mozilla FireFox* browser. For optimal use of GLWMS it is recommended that users download *FireFox* at: <a href="https://www.mozilla.org/en-US/firefox/new/">https://www.mozilla.org/en-US/firefox/new/</a>

#### 1: Create a GLWMS account

Login/Logout > Create New Login > Enter information using naming convention below > Submit Username Naming Convention: First initial, last name, abbreviated code for your organization (below). Password must be at least six characters long and include at least one letter and one number.

- The Andersons (AND)
- Brown Milling (BM)
- Cooperative Elevator Company (CEC)
- Conservation District (CD)
- Crop Production Services (CPS)
- Dow AgroSciences (DOW)

- Helena Chemical Company (HCC)
- Michigan Sugar (MS)
- County level NRCS (NRCS)
- Star of the West (SOW)
- Syngenta (SYN)
- Wilbur Ellis (WE)

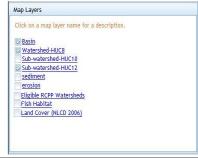
Example: John Doe from Crop Production Services' ID would be "JDoeCPS"

#### 2: Locate a field of interest

Turn on the "Eligible Watershed Layer" in the map legend and zoom in on a field of interest

OR

Navigation > Enter address or coordinates > Find Location



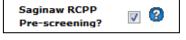
Digitizer:

#### 3: Digitize your site for analysis

To run any calculation, you first must digitize a site. Digitizing refers to "drawing" a site on the map.

Go to the Field-scale Analysis window > Click on Analysis tab > Select the Field-scale Analysis button > Click on the Activate button at top of the Field-scale Analysis window > Outline the perimeter of the field by left-clicking around area > To complete the shape, double click. The completed polygon will be shaded in green.

#### 4: Complete the pre-screening analysis



Go to Baseline NPS tab (still in Analysis window) > Name project using suggested naming convention below > Select the "Saginaw RCPP Screening?" check box > Calculate > Review results to determine if HIGH, MEDIUM or LOW priority > Save scenario using naming convention below.

Project Naming Convention: "Producer's last name and first initial\_County." If privacy concerns, use a code or other format but be consistent.

| Example: Joe Smith from Huron County would be > "SmithJ\_Huron"

Save Scenario Naming Convention: "Field location description Prescreen". Use personal preference for location ID (e.g., cross streets).

For MEDIUM and HIGH priority fields, move to STEP 3.

#### **STEP 3: IDENTIFY RESOURCE CONCERNS and CONSERVATION PRACTICES**

3-A.) Complete the *Resource Concerns Form* (below) for each field included in this application.

Date Form Completed:			
Do these resource concerns	☐ Yes		
apply to all the fields in this application?		Please make copies of this form and fill out multiple forms for unique fields.	
Natural Resource Concern	Field Inventory/ Evidence	Field ID:  Please attach map or GLWMS	
		report to identify fields.	
Water			
	☐ Wet, poorly drained areas in field		
	$\square$ Stressed plants from too much wa	iter or drowned out	
	☐ Crop residue removed		
o III	$\square$ No irrigation scheduling		
Quality (check all that apply)	$\square$ Sediment deposits at field edge		
(check all that apply)	☐ Nutrient application overlaps visib	ole	
	☐ No manure application setbacks from surface water		
	☐ Manure not incorporated		
	☐ Evidence of fertilizer, chemical, manure, petroleum, oil or other spills		
Soil			
	☐ Concentrated flow paths		
	☐ Silt build up on plant base/stem		
Sheet and Rill Erosion	☐ Cutting on banks		
(check all that apply)	☐ Broken tile/ blow outs		
	☐ No buffer between field and surface water		
	☐ Compacted soil		
ue 15 ·	☐ Blowing soil evidence		
Wind Erosion (check all that apply)	☐ Wind damaged plants		
(encontain that apply)	☐ Dust on snow		
	☐ Tile drained muck soils		
Organic Matter Depletion (check all that apply)	☐ Poor residue management		
(check an that apply)	☐ Clean till		
	☐ No cover crop in rotation		

#### **Basic Information Collection Form**

#### 3-B.) Identify conservation practice(s) to evaluate

Review the list of eligible practices (in *Table 1* (below) and in *Table 2* on page 8) and make note of any potential practices that would help address the documented resource concerns from Step 3-A. These conservation practices will be used in evaluating conservation scenarios in Step 4.



PLEASE NOTE: If cover crops are one of the conservation practices selected, please provide NRCS with three years of predicted cover crops species to be planted on each field.

Table 1: Conservation Practices for Common Natural Resource Concerns.

Surface Water Quality Degradation  Conservation Cover (327) Cover Crop (340) Drainage Water Mgmt. (554)/Structure for Water Control (587) Filter Strip (393) Nutrient Management (590) Residue and Tillage MgmtNo-Till (329) or Reduced Till (345) Riparian Herbaceous Cover (390) Conservation Cover (327) Cover Crop (340) Filter Strip (393) Residue and Tillage MgmtNo-Till (329) or Reduced Till (345) Riparian Herbaceous Cover (390)  Soil Erosion  Sheet and Rill  Conservation Cover (327) Cover Crop (340) Residue and Tillage MgmtNo-Till (329) or Reduced Till (345) Riparian Herbaceous Cover (390)  Conservation Cover (327) Cover Crop (340) Drainage Water Mgmt. (554)/Structure for Water Control (587) Residue and Tillage MgmtNo-Till (329) or Reduced Till (345)  Soil Quality Degradation  Conservation Cover (327) Cover Crop (340) Drainage Water Mgmt. (554)/Structure for Water Control (587) Filter Strip (393) Nutrient Management (590) Residue and Tillage MgmtNo-Till (329) or Reduced Till (345) Riparian Herbaceous Cover (390) Conservation Cover (327) Cover Crop (340) Prainage Water Mgmt. (554)/Structure for Water Control (587) Filter Strip (393) Nutrient Management (590) Residue and Tillage MgmtNo-Till (329) or Reduced Till (345) Riparian Herbaceous Cover (390) Conservation Cover (327) Cover Crop (340) Filter Strip (393)	Natural Resource Concern & Component	RCPP-EQIP Conservation Practices/Codes Providing Positive Impacts		
Cover Crop (340) Drainage Water Mgmt. (554)/Structure for Water Control (587)  Filter Strip (393) Nutrient Management (590) Residue and Tillage Mgmt.—No-Till (329) or Reduced Till (345) Riparian Herbaceous Cover (390)  Conservation Cover (327) Cover Crop (340) Filter Strip (393) Residue and Tillage Mgmt.—No-Till (329) or Reduced Till (345) Riparian Herbaceous Cover (390)  Soil Erosion  Conservation Cover (327) Cover Crop (340) Riparian Herbaceous Cover (390)  Sheet and Rill Conservation Cover (327) Cover Crop (340) Residue and Tillage Mgmt.—No-Till (329) or Reduced Till (345) Riparian Herbaceous Cover (390)  Conservation Cover (327) Cover Crop (340) Drainage Water Mgmt. (554)/Structure for Water Control (587) Residue and Tillage Mgmt.—No-Till (329) or Reduced Till (345)  Soil Quality Degradation  Conservation Cover (327) Cover Crop (340) Drainage Water Mgmt. (554)/Structure for Water Control (587) Filter Strip (393) Nutrient Management (590) Residue and Tillage Mgmt.—No-Till (329) or Reduced Till (345) Riparian Herbaceous Cover (390)  Conservation Cover (327) Cover Crop (340) Drainage Water Mgmt.—No-Till (329) or Reduced Till (345) Riparian Herbaceous Cover (390) Conservation Cover (327) Cover Crop (340)	Surface Water Quality Degradation			
Drainage Water Mgmt. (554)/Structure for Water Control (587)  Filter Strip (393)  Nutrient Management (590)  Residue and Tillage Mgmt.—No-Till (329) or Reduced Till (345)  Riparian Herbaceous Cover (390)  Sediment  Filter Strip (393)  Residue and Tillage Mgmt.—No-Till (329) or Reduced Till (345)  Riparian Herbaceous Cover (390)  Soil Erosion  Sheet and Rill  Conservation Cover (327)  Cover Crop (340)  Residue and Tillage Mgmt.—No-Till (329) or Reduced Till (345)  Riparian Herbaceous Cover (390)  Conservation Cover (327)  Cover Crop (340)  Residue and Tillage Mgmt.—No-Till (329) or Reduced Till (345)  Riparian Herbaceous Cover (327)  Cover Crop (340)  Drainage Water Mgmt. (554)/Structure for Water Control (587)  Residue and Tillage Mgmt.—No-Till (329) or Reduced Till (345)  Soil Quality Degradation  Conservation Cover (327)  Cover Crop (340)  Drainage Water Mgmt. (554)/Structure for Water Control (587)  Filter Strip (393)  Nutrient Management (590)  Residue and Tillage Mgmt.—No-Till (329) or Reduced Till (345)  Riparian Herbaceous Cover (390)  Conservation Cover (327)  Cover Crop (340)  Conservation Cover (329)  Conservation Cover (329)  Conservation Cover (329)		Conservation Cover (327)		
Nutrients    Filter Strip (393)   Nutrient Management (590)     Residue and Tillage MgmtNo-Till (329) or Reduced Till (345)     Riparian Herbaceous Cover (327)     Cover Crop (340)     Filter Strip (393)     Residue and Tillage MgmtNo-Till (329) or Reduced Till (345)     Riparian Herbaceous Cover (327)     Cover Crop (340)     Residue and Tillage MgmtNo-Till (329) or Reduced Till (345)     Riparian Herbaceous Cover (390)     Soil Erosion   Conservation Cover (327)     Cover Crop (340)     Residue and Tillage MgmtNo-Till (329) or Reduced Till (345)     Riparian Herbaceous Cover (390)     Conservation Cover (327)     Cover Crop (340)     Drainage Water Mgmt. (554)/Structure for Water Control (587)     Residue and Tillage MgmtNo-Till (329) or Reduced Till (345)     Soil Quality Degradation   Conservation Cover (327)     Cover Crop (340)     Drainage Water Mgmt. (554)/Structure for Water Control (587)     Filter Strip (393)     Nutrient Management (590)     Residue and Tillage MgmtNo-Till (329) or Reduced Till (345)     Riparian Herbaceous Cover (390)     Conservation Cover (327)     Cover Crop (340)     Cover Crop		Cover Crop (340)		
Nutrient Management (590) Residue and Tillage MgmtNo-Till (329) or Reduced Till (345) Riparian Herbaceous Cover (390)  Conservation Cover (327) Cover Crop (340) Filter Strip (393) Residue and Tillage MgmtNo-Till (329) or Reduced Till (345) Riparian Herbaceous Cover (390)  Soil Erosion  Conservation Cover (327) Cover Crop (340) Residue and Tillage MgmtNo-Till (329) or Reduced Till (345) Riparian Herbaceous Cover (390)  Conservation Cover (327) Cover Crop (340) Residue and Tillage MgmtNo-Till (329) or Reduced Till (345) Riparian Herbaceous Cover (390)  Conservation Cover (327) Cover Crop (340) Drainage Water Mgmt. (554)/Structure for Water Control (587) Residue and Tillage MgmtNo-Till (329) or Reduced Till (345)  Soil Quality Degradation  Conservation Cover (327) Cover Crop (340) Drainage Water Mgmt. (554)/Structure for Water Control (587) Filter Strip (393) Nutrient Management (590) Residue and Tillage MgmtNo-Till (329) or Reduced Till (345) Riparian Herbaceous Cover (390) Conservation Cover (327) Cover Crop (340)		Drainage Water Mgmt. (554)/Structure for Water Control (587)		
Residue and Tillage MgmtNo-Till (329) or Reduced Till (345) Riparian Herbaceous Cover (390)  Conservation Cover (327)  Cover Crop (340) Filter Strip (393) Residue and Tillage MgmtNo-Till (329) or Reduced Till (345) Riparian Herbaceous Cover (390)  Soil Erosion  Conservation Cover (327) Cover Crop (340) Residue and Tillage MgmtNo-Till (329) or Reduced Till (345) Riparian Herbaceous Cover (390)  Conservation Cover (327) Cover Crop (340) Prainage Water MgmtNo-Till (329) or Reduced Till (345) Residue and Tillage MgmtNo-Till (329) or Reduced Till (345)  Soil Quality Degradation  Conservation Cover (327) Cover Crop (340) Drainage Water Mgmt.(554)/Structure for Water Control (587) Filter Strip (393) Nutrient Management (590) Residue and Tillage MgmtNo-Till (329) or Reduced Till (345) Riparian Herbaceous Cover (390) Conservation Cover (327) Cover Crop (340)	Nutrients	Filter Strip (393)		
Riparian Herbaceous Cover (390)  Conservation Cover (327)  Cover Crop (340)  Filter Strip (393)  Residue and Tillage MgmtNo-Till (329) or Reduced Till (345) Riparian Herbaceous Cover (390)  Soil Erosion  Conservation Cover (327)  Cover Crop (340)  Residue and Tillage MgmtNo-Till (329) or Reduced Till (345) Riparian Herbaceous Cover (390)  Conservation Cover (327)  Cover Crop (340)  Drainage Water Mgmt.(554)/Structure for Water Control (587)  Residue and Tillage MgmtNo-Till (329) or Reduced Till (345)  Soil Quality Degradation  Conservation Cover (327)  Cover Crop (340)  Drainage Water Mgmt.(554)/Structure for Water Control (587)  Filter Strip (393)  Nutrient Management (590)  Residue and Tillage MgmtNo-Till (329) or Reduced Till (345)  Riparian Herbaceous Cover (390)  Conservation Cover (327)  Cover Crop (340)		Nutrient Management (590)		
Sediment  Sediment  Conservation Cover (327)  Cover Crop (340)  Filter Strip (393)  Residue and Tillage MgmtNo-Till (329) or Reduced Till (345)  Riparian Herbaceous Cover (390)  Soil Erosion  Conservation Cover (327)  Cover Crop (340)  Residue and Tillage MgmtNo-Till (329) or Reduced Till (345)  Riparian Herbaceous Cover (390)  Conservation Cover (327)  Cover Crop (340)  Drainage Water Mgmt.(554)/Structure for Water Control (587)  Residue and Tillage MgmtNo-Till (329) or Reduced Till (345)  Soil Quality Degradation  Conservation Cover (327)  Cover Crop (340)  Drainage Water Mgmt.(554)/Structure for Water Control (587)  Cover Crop (340)  Drainage Water Mgmt.(554)/Structure for Water Control (587)  Filter Strip (393)  Nutrient Management (590)  Residue and Tillage MgmtNo-Till (329) or Reduced Till (345)  Riparian Herbaceous Cover (390)  Conservation Cover (327)  Cover Crop (340)		Residue and Tillage MgmtNo-Till (329) or Reduced Till (345)		
Cover Crop (340) Filter Strip (393) Residue and Tillage MgmtNo-Till (329) or Reduced Till (345) Riparian Herbaceous Cover (390)  Soil Erosion  Conservation Cover (327) Cover Crop (340) Residue and Tillage MgmtNo-Till (329) or Reduced Till (345) Riparian Herbaceous Cover (390)  Conservation Cover (327) Cover Crop (340)  Drainage Water Mgmt.(554)/Structure for Water Control (587) Residue and Tillage MgmtNo-Till (329) or Reduced Till (345)  Soil Quality Degradation  Conservation Cover (327) Cover Crop (340) Drainage Water Mgmt.(554)/Structure for Water Control (587) Filter Strip (393) Nutrient Management (590) Residue and Tillage MgmtNo-Till (329) or Reduced Till (345) Riparian Herbaceous Cover (390) Conservation Cover (327) Cover Crop (340) Conservation Cover (327) Cover Crop (340)		Riparian Herbaceous Cover (390)		
Sediment  Filter Strip (393)  Residue and Tillage MgmtNo-Till (329) or Reduced Till (345)  Riparian Herbaceous Cover (390)  Sheet and Rill  Conservation Cover (327)  Cover Crop (340)  Residue and Tillage MgmtNo-Till (329) or Reduced Till (345)  Riparian Herbaceous Cover (390)  Conservation Cover (327)  Cover Crop (340)  Drainage Water Mgmt.(554)/Structure for Water Control (587)  Residue and Tillage MgmtNo-Till (329) or Reduced Till (345)  Soil Quality Degradation  Conservation Cover (327)  Cover Crop (340)  Drainage Water Mgmt.(554)/Structure for Water Control (587)  Filter Strip (393)  Nutrient Management (590)  Residue and Tillage MgmtNo-Till (329) or Reduced Till (345)  Riparian Herbaceous Cover (390)  Conservation Cover (327)  Cover Crop (340)		Conservation Cover (327)		
Residue and Tillage MgmtNo-Till (329) or Reduced Till (345) Riparian Herbaceous Cover (390)  Soil Erosion  Conservation Cover (327) Cover Crop (340) Residue and Tillage MgmtNo-Till (329) or Reduced Till (345) Riparian Herbaceous Cover (390) Conservation Cover (327) Cover Crop (340) Drainage Water Mgmt.(554)/Structure for Water Control (587) Residue and Tillage MgmtNo-Till (329) or Reduced Till (345)  Soil Quality Degradation  Conservation Cover (327) Cover Crop (340) Drainage Water Mgmt.(554)/Structure for Water Control (587) Filter Strip (393) Nutrient Management (590) Residue and Tillage MgmtNo-Till (329) or Reduced Till (345) Riparian Herbaceous Cover (390) Conservation Cover (327) Cover Crop (340)		Cover Crop (340)		
Riparian Herbaceous Cover (390)  Soil Erosion  Conservation Cover (327) Cover Crop (340) Residue and Tillage MgmtNo-Till (329) or Reduced Till (345) Riparian Herbaceous Cover (390) Conservation Cover (327) Cover Crop (340) Drainage Water Mgmt.(554)/Structure for Water Control (587) Residue and Tillage MgmtNo-Till (329) or Reduced Till (345)  Soil Quality Degradation  Conservation Cover (327) Cover Crop (340) Drainage Water Mgmt.(554)/Structure for Water Control (587) Filter Strip (393) Nutrient Management (590) Residue and Tillage MgmtNo-Till (329) or Reduced Till (345) Riparian Herbaceous Cover (390) Conservation Cover (327) Cover Crop (340)	Sediment	Filter Strip (393)		
Soil Erosion    Conservation Cover (327)		Residue and Tillage MgmtNo-Till (329) or Reduced Till (345)		
Soil Erosion    Conservation Cover (327)				
Cover Crop (340)  Residue and Tillage MgmtNo-Till (329) or Reduced Till (345)  Riparian Herbaceous Cover (390)  Conservation Cover (327)  Cover Crop (340)  Drainage Water Mgmt.(554)/Structure for Water Control (587)  Residue and Tillage MgmtNo-Till (329) or Reduced Till (345)  Soil Quality Degradation  Conservation Cover (327)  Cover Crop (340)  Drainage Water Mgmt.(554)/Structure for Water Control (587)  Filter Strip (393)  Nutrient Management (590)  Residue and Tillage MgmtNo-Till (329) or Reduced Till (345)  Riparian Herbaceous Cover (390)  Conservation Cover (327)  Cover Crop (340)	Soil Erosion			
Sheet and Rill  Residue and Tillage MgmtNo-Till (329) or Reduced Till (345)  Riparian Herbaceous Cover (390)  Conservation Cover (327)  Cover Crop (340)  Drainage Water Mgmt.(554)/Structure for Water Control (587)  Residue and Tillage MgmtNo-Till (329) or Reduced Till (345)  Soil Quality Degradation  Conservation Cover (327)  Cover Crop (340)  Drainage Water Mgmt.(554)/Structure for Water Control (587)  Filter Strip (393)  Nutrient Management (590)  Residue and Tillage MgmtNo-Till (329) or Reduced Till (345)  Riparian Herbaceous Cover (390)  Conservation Cover (327)  Cover Crop (340)		Conservation Cover (327)		
Residue and Tillage MgmtNo-Till (329) or Reduced Till (345) Riparian Herbaceous Cover (390)  Conservation Cover (327)  Cover Crop (340)  Drainage Water Mgmt.(554)/Structure for Water Control (587) Residue and Tillage MgmtNo-Till (329) or Reduced Till (345)  Soil Quality Degradation  Conservation Cover (327)  Cover Crop (340)  Drainage Water Mgmt.(554)/Structure for Water Control (587)  Filter Strip (393)  Nutrient Management (590)  Residue and Tillage MgmtNo-Till (329) or Reduced Till (345)  Riparian Herbaceous Cover (390)  Conservation Cover (327)  Cover Crop (340)	Sheet and Rill	Cover Crop (340)		
Wind  Conservation Cover (327)  Cover Crop (340)  Drainage Water Mgmt.(554)/Structure for Water Control (587)  Residue and Tillage MgmtNo-Till (329) or Reduced Till (345)  Soil Quality Degradation  Conservation Cover (327)  Cover Crop (340)  Drainage Water Mgmt.(554)/Structure for Water Control (587)  Filter Strip (393)  Nutrient Management (590)  Residue and Tillage MgmtNo-Till (329) or Reduced Till (345)  Riparian Herbaceous Cover (390)  Conservation Cover (327)  Cover Crop (340)	Sheet and Kill	Residue and Tillage MgmtNo-Till (329) or Reduced Till (345)		
Wind  Cover Crop (340)  Drainage Water Mgmt.(554)/Structure for Water Control (587)  Residue and Tillage MgmtNo-Till (329) or Reduced Till (345)  Soil Quality Degradation  Conservation Cover (327)  Cover Crop (340)  Drainage Water Mgmt.(554)/Structure for Water Control (587)  Filter Strip (393)  Nutrient Management (590)  Residue and Tillage MgmtNo-Till (329) or Reduced Till (345)  Riparian Herbaceous Cover (390)  Conservation Cover (327)  Cover Crop (340)		Riparian Herbaceous Cover (390)		
Wind  Drainage Water Mgmt.(554)/Structure for Water Control (587)  Residue and Tillage MgmtNo-Till (329) or Reduced Till (345)  Soil Quality Degradation  Conservation Cover (327)  Cover Crop (340)  Drainage Water Mgmt.(554)/Structure for Water Control (587)  Filter Strip (393)  Nutrient Management (590)  Residue and Tillage MgmtNo-Till (329) or Reduced Till (345)  Riparian Herbaceous Cover (390)  Conservation Cover (327)  Cover Crop (340)		Conservation Cover (327)		
Drainage Water Mgmt.(554)/Structure for Water Control (587)  Residue and Tillage MgmtNo-Till (329) or Reduced Till (345)  Soil Quality Degradation  Conservation Cover (327)  Cover Crop (340)  Drainage Water Mgmt.(554)/Structure for Water Control (587)  Filter Strip (393)  Nutrient Management (590)  Residue and Tillage MgmtNo-Till (329) or Reduced Till (345)  Riparian Herbaceous Cover (390)  Conservation Cover (327)  Cover Crop (340)	Min al	Cover Crop (340)		
Conservation Cover (327)  Cover Crop (340)  Drainage Water Mgmt.(554)/Structure for Water Control (587)  Filter Strip (393)  Nutrient Management (590)  Residue and Tillage MgmtNo-Till (329) or Reduced Till (345)  Riparian Herbaceous Cover (390)  Conservation Cover (327)  Cover Crop (340)	Willu	Drainage Water Mgmt.(554)/Structure for Water Control (587)		
Conservation Cover (327)  Cover Crop (340)  Drainage Water Mgmt.(554)/Structure for Water Control (587)  Filter Strip (393)  Nutrient Management (590)  Residue and Tillage MgmtNo-Till (329) or Reduced Till (345)  Riparian Herbaceous Cover (390)  Conservation Cover (327)  Cover Crop (340)		Residue and Tillage MgmtNo-Till (329) or Reduced Till (345)		
Cover Crop (340)  Drainage Water Mgmt.(554)/Structure for Water Control (587)  Filter Strip (393)  Nutrient Management (590)  Residue and Tillage MgmtNo-Till (329) or Reduced Till (345)  Riparian Herbaceous Cover (390)  Conservation Cover (327)  Cover Crop (340)	Soil Quality Degradation			
Organic Matter Depletion  Filter Strip (393)  Nutrient Management (590)  Residue and Tillage MgmtNo-Till (329) or Reduced Till (345)  Riparian Herbaceous Cover (390)  Conservation Cover (327)  Cover Crop (340)		Conservation Cover (327)		
Organic Matter Depletion  Filter Strip (393)  Nutrient Management (590)  Residue and Tillage MgmtNo-Till (329) or Reduced Till (345)  Riparian Herbaceous Cover (390)  Conservation Cover (327)  Cover Crop (340)		Cover Crop (340)		
Nutrient Management (590)  Residue and Tillage MgmtNo-Till (329) or Reduced Till (345)  Riparian Herbaceous Cover (390)  Conservation Cover (327)  Cover Crop (340)		Drainage Water Mgmt.(554)/Structure for Water Control (587)		
Residue and Tillage MgmtNo-Till (329) or Reduced Till (345)  Riparian Herbaceous Cover (390)  Conservation Cover (327)  Cover Crop (340)	Organic Matter Depletion	Filter Strip (393)		
Riparian Herbaceous Cover (390)  Conservation Cover (327)  Cover Crop (340)		Nutrient Management (590)		
Conservation Cover (327) Cover Crop (340)		Residue and Tillage MgmtNo-Till (329) or Reduced Till (345)		
Cover Crop (340)		Riparian Herbaceous Cover (390)		
Commention		Conservation Cover (327)		
Compaction Filter Strip (393)		Cover Crop (340)		
<u> </u>	Compaction	Filter Strip (393)		
Residue and Tillage MgmtNo-Till (329) or Reduced Till (345)		Residue and Tillage MgmtNo-Till (329) or Reduced Till (345)		
Riparian Herbaceous Cover (390)		Riparian Herbaceous Cover (390)		

#### 3-B.) Identify conservation practice(s) to evaluate (continued...)

Please make your conservation practice selections, below. These conservation practices will be used in evaluating conservation scenarios in Step 4.

**Table 2:** Conservation Practice Descriptions

Conservation Practices/ NRCS Practice Codes	Description	<b>√</b>
Nutrient Management Plan (NMP) (104)	After taking a soil test, setting realistic yield goals, and taking credit for contributions from previous years' crops and manure applications, crop nutrient needs are determined and included in a NMP. NMPs are prepared in collaboration with the grower and, if included in a Conservation Program Contract, must be written by a Technical Service Provider.	
Nutrient Management (590)	Nutrients are applied according to a NMP. Recordkeeping is required. Sound nutrient management reduces input costs and protects water quality by preventing over-application of nutrients.	
Drainage Water Management Plan (DWMP) (130)	A DWMP provides the grower a framework for the implementation of DWM. If the plan is included in a Conservation Program Contract, it must be written by a Technical Service Provider.	
Drainage Water Management (DWM)(554)  Supporting Practices: Structure for Water Control (587) Underground Outlet (620) Critical Area Planting (342) Mulching (484)	DWM is the control of soil water table elevations and the timing of water discharges from agricultural drainage systems using water control structures. DWM improves water quality by reducing nutrient loading from drainage systems into waters downstream; improves plant productivity, health and vigor; reduces the rate of oxidation of organic soils; reduces wind erosion; and provides seasonal wildlife habitat.	
Conservation Cover (327)	Permanent vegetative cover is established and maintained to reduce soil erosion and sedimentation, improve water and soil quality, and enhance wildlife habitat.	
Residue and Tillage Management – No-Till (329) and Residue and Tillage Management – Reduced Till (345)	planting provides cover for the soil at critical times of the year. The residue is left on the surface by reducing tillage operations and turning less soil. The residue prevents soil erosion and protects water quality;	
Cover Crop (340)	Grasses, legumes, forbs, or other herbaceous plants are established to reduce erosion caused by water or wind; help increase soil organic matter; capture and recycle excess nutrients; fix nitrogen for the next year's crop; attract beneficial insects and provide over-wintering sites for the next year; suppress weed populations; and increase available soil moisture by providing insulating mulch.	
Riparian Herbaceous Cover (390)	Areas of grasses and forbs established adjacent to a stream or lake to pro- vide wildlife habitat, and improve and protect water quality by removing nutrients and sediment from surface runoff.	
Areas of grass and/or forbs that remove nutrients and sediment from overland flow before it reaches environmentally sensitive areas. These areas also provide wildlife habitat.		

#### STEP 4: EVALUATE CONSERVATION

#### 4-A.) Evaluating conservation practices

Reminder: please use only HIGH and MEDIUM priority fields for the remainder of this application. If you would like to pursue conservation options for low priority fields that do not qualify for RCPP, please contact The Nature Conservancy at <a href="maintenant-saginawBayRCPP@tnc.org">SaginawBayRCPP@tnc.org</a> for PfP options.

To evaluate conservation on RCPP eligible fields using the practices selected in Step 3B (page 8), start here.

All HIGH and MEDIUM priority fields need to be scored in GLWMS by prescribing an eligible conservation practice (or suite of practices) in the GLWMS.

#### If interested in:

- Conservation Cover (327)
- Residue and Tillage Management No-Till (329)
- Residue and Tillage Management Reduced Till (345)
- Cover Crops (340)
- Riparian Herbaceous Cover (390)
- Filter Strip (393)

If interested in:

- Nutrient management plans (NMP) (104)
- Nutrient management (590)
- Drainage water management plans (DWMP) (130)
- Drainage water management (554) & support practices:
  - Structure for water control (587)
  - o Underground outlet (620)
  - O Mulching (484)

Run GLWMS conservation scenarios. See the instructions on the page 10 for guidance on scoring and saving conservation scenarios.

Running this tool on an individual field should take less than three minutes. If there are many fields (more than 10) please contact Ben Wickerham with The Nature Conservancy (benjamin.wickerham@tnc.org). Ben will assist you in handling large number of fields.

When all fields have had conservation scenarios applied and have received scores, save the results into a detailed report (generated in GLWMS) and include it with this application.

*Note:* if cover crops are selected, please provide NRCS with three years of predicted cover crops species to be planted on each field.

**Enter project score from GLWMS HERE:** 

These practices cannot be scored using the GLWMS. Instead, please use the manual scoring method, below, by completing boxes A, B & C.

**A.** For a plan, NMP or DWMP activities ONLY, please assign: <u>110 points.</u>

**B.** What is the current water quality within the area where the field(s) is located? (Use the "Fish Habitat" map layer in GLWMS to determine).

Circle a fish health category, below:	Points
Not Impacted	25
Slightly Impacted	45
Moderately Impacted	70
Very Impacted	100
Severely Impacted	140

**C.** What is the total score of this project? *Please add scores from A & B to get total:* 

(A) **110** 

= (C)

Or

#### **GLWMS SCORING Instructions**

#### 1: Complete Scoring Process (only if field is HIGH or MEDIUM priority)

Field-scale Analysis > Compare 2 NPS Scenarios > Select HIT model > Specify <u>current</u> land condition for Scenario 1-1 > Specify <u>recommended BMP</u> for Scenario 1-2 > Calculate > Save Scenario using naming convention below > Generate Detailed Report > Record the Final Score > Save as PDF and print

Use table to select GLWMS BMPs:

Table 3: EQIP to GWMS BMPs

PRACTICE CODE	EQIP PRACTICE	ASSOCIATED PRACTICE(S) IN GLWMS		
327	Conservation Cover	Grass (GRA)		
329	Residue & Tillage Management, No-till	No-till (NTL)		
340	Cover Crop	Choose appropriate option as the BMP: Conventional till with cover crop (CCC) No-till with cover crop (NCC) Mulch till with cover crop (MCC)		
345	Residue & Tillage Management, Reduced-till	Mulch-till (MTL)		
390	Riparian Herbaceous Cover	Buffer Strip (BUF) Make sure the polygon is only drawn along riparian area.		
393	Filter Strip	Buffer Strip (BUF) Make sure the polygon is only drawn along riparian area.		
104	Nutrient management plans (NPS)			
590	Nutrient management	These options are not available in GLWMS.  Please see manual scoring method found on page 9.		
130	Drainage water management plan			
554	Drainage water management			

Save Scenario Naming Convention: "Field location description + BMP code". Use personal preference for location ID (e.g., cross streets).

IF evaluating multiple practices that do not occur on same number of acres: Complete two "Compare 2 NPS Scenario" analyses > Save Scenarios > Generate Reports

> Average Scores

#### Saginaw Bay Watershed RCPP Scoring

Final Score: 400 (out of 400)

- Water Quality Score: 140 (out of 140)
- Sediment Savings Score: 260 (out of 260)

#### 2: Access Save Scenarios

Analysis > My Projects > Select Project > Select Scenario > Select "Edit Scenario" > Specify installed and associated program > Specify contract date if applicable > Save changes



Before continuing, please review the NRCS Conservation Plan requirement.

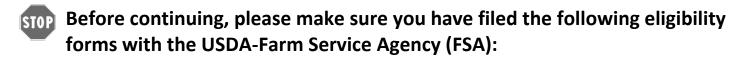
#### 4-B.) Is there a Conservation Plan already in place?

Has a Conservation Plan previously been developed for the applicant by NRCS?  $\Box$  Yes  $\Box$  No, I need one developed

If you selected "YES" please check that your resource concerns and recommended conservation practices align to what has already been established in the NRCS Conservation Plan. If available, please also use the NRCS Conservation Plan as guidance in Steps 3 and 4.

If you selected "NO", please submit completed application packet to the appropriate NRCS county office and NRCS will handle writing a Conservation Plan for the applicant. Establishing a Conservation Plan is required prior to NRCS awarding a contract. If no Conservation Plan is currently in place, please utilize the tables on pages 7 and 8 as guidance on selecting conservation practices.

#### STEP 5: USDA ELIGIBILITY



- CCC-933 Average Adjusted Gross Income
- AD 1026 HEL and Wetland Conservation Certification
- Proof of ownership or control of the land to be enrolled in the program

FSA offices are co-located with local NRCS offices—please see "Who to Call" form on page 16 for location information.

#### STEP 6: NRCS APPLICATION

#### **CONSERVATION PROGRAM APPLICATION**

Name:	Application Number:		
Address:	Application Date:		
	County and State:		
Email:			
Telephone:	Watershed:		
	Subaccount:		
	Subaccount.		
Location (Legal Description or Farm and Tract Number	·):		
Yes □ No Do you have farm reco Service Center Agency?	ords established with the appropriate USDA		
If no, you must establish them with the approsubmitting this application.	opriate USDA Service Center Agency prior to		
2. This is an application to participate in the	:		
☐ Agricultural Management Assistance (AMA)	☐ Environmental Quality Incentives Program (EQIP)		
□ Conservation Stewardship Program (CSP)	Agriculture Conservation Easement Program (ACEP) - Wetland Reserve Easements (WRE)		
✓ Regional Conservation Partnership Program (RCPP)	<ul><li>Regional Conservation Partnership Program (RCPP)</li></ul>		
✓ EQIP	ACEP- (WRE)		
□ CSP	<ul> <li>Healthy Forest Reserve Program (HFRP)</li> </ul>		
3. Are you applying to participate in a const following):	ervation program as an (check one of the		
☐ Individual			
a) Please enter your legal name and tax	identification number:		
Name:	Tax Number:		
☐ Entity (Corporation, Limited Partnership,	•		
<ul> <li>a) Please enter entity legal name and tax</li> <li>Name:</li> </ul>	dentification number:  Tax Number:		
b)   Yes   No   Do you have appropriate documents including proof to sign for the			
entity?	ophate documents including proof to sign for the		
☐ <b>Joint Operation</b> (General Partnership, Jo	pint Venture)		
a) Please enter joint operation legal name			
Name:	Tax Number:		
b) \( \subseteq \text{Yes}  \text{No} \) Do you have appropriate documents including proof to sign for the operation?			

4. A Dun & Bradstreet Data Universal Numbering System (DUNS) number and current registrations in the Central Contractor Registration (CCR) database are required for receiving payment under an Employer Identification Number (EIN). An EIN is also known as a Federal Tax Identification Number, and is used to identify a business entity. Please note that the entity-applicants must obtain a DUNS number, register it under the legal business name which matches the Internal Revenue Service (IRS) records for the applicable EIN, and such legal business name must match the name identified above as the applicant requesting participation in the named program. If your entity does not have a DUNS number, information is available at <a href="http://fedgov.dnb.com/webform">https://www.sam.gov/</a>

	DUNS Number:	Registration Activation Date:		
5.	Is the land being offered for enrolln livestock production?  ☐ Crop Production ☐ Livestock Production	nent used for crop (including forest-related) or  Crop Type:  Livestock Type:		
6.	The land offered under this applica  ☐ Private Land ☐ Public Land (Federal, State, or Lo ☐ Tribal, Alloted, Ceded or Indian L	ocal Government)		
7.	<ul> <li>Certification of control of the land offered under the application:         <ul> <li>Deed or other evidence of land ownership (required for all ACEP-WRE applications)</li> <li>Written lease agreement                 Years of control are through</li> <li>Other agreement or legal conveyance (describe):                       Years of control are through</li> </ul> </li> </ul>			
8.	☐ Yes ☐ No Is the land offered conservation program?	d under this application enrolled in any other		
9.	<ul> <li>□ Limited Resource Farmer or Ran</li> <li>□ Beginning Farmer or Rancher</li> <li>□ Socially Disadvantaged Farmer of</li> <li>□ Veteran Farmer or Rancher</li> <li>□ Not Applicable</li> <li>If you wish to apply in any of these can</li> </ul>			

**Limited Resource Farmer or Rancher** – The term "Limited Resource Farmer or Rancher" means a participant:

- With direct or indirect gross farm sales not more than the current indexed value in each of the previous two years, and
- Who has a total household income at or below the national poverty level for a family of four, or less than 50 percent of county median household income in each of the previous two years.

A legal entity or joint operation can be a Limited Resource Farmer or Rancher only if all individual members independently qualify. A Self-Determination Tool is available to the public and may be

completed on-line or printed and completed hardcopy at: https://lrftool.sc.egov.usda.gov/

**Beginning Farmer or Rancher**– The term "Beginning Farmer or Rancher" means a participant who:

- Has not operated a farm or ranch, or who has operated a farm or ranch for not more than 10 consecutive years. This requirement applies to all members of a legal entity, and who
- Will materially and substantially participate in the operation of the farm or ranch.

In the case of a contract with an individual, individually or with the immediate family, material and substantial participation requires that the individual provide substantial day-to-day labor and management of the farm or ranch, consistent with the practices in the county or State where the farm is located.

In the case of a contract made with a legal entity, all members must materially and substantially participate in the operation of the farm or ranch. Material and substantial participation requires that the members provide some amount of the management, or labor and management necessary for day-to-day activities, such that if the members did not provide these inputs, operation of the farm or ranch would be seriously impaired.

**Socially Disadvantaged Farmer or Rancher**- The term "Socially Disadvantaged" means an individual or entity who is a member of a socially disadvantaged group. For an entity, at least 50 percent ownership in the farm business must be held by socially disadvantaged individuals. A socially disadvantaged group is a group whose members have been subject to racial or ethnic prejudice because of their identity as members of a group without regard to their individual qualities.

These groups consist of the following:

- American Indians or Alaskan Natives
- Asians
- · Blacks or African Americans
- Native Hawaiians or other Pacific Islanders
- Hispanics.

Note: Gender alone is not a covered group for the purposes of NRCS conservation programs. The term entities reflect a broad interpretation to include partnerships, couples, legal entities, etc.

Veteran Farmer or Rancher- The term "Veteran Farmer or Rancher" means a farmer or rancher who:

- Served in the active military, naval, or air service, and
- Who was discharged or released from the service under conditions other than dishonorable, and
- Who has not operated a farm or ranch; or has operated a farm or ranch for not more than 10 consecutive years.

A legal entity or joint operation can be a Veteran Farmer or Rancher only if all individual members independently qualify.

10. Is	any of the land offered for enrollment under this application:
	Certified Organic by the National Organic Program (NOP)
	Transitioning to become Certified Organic by the NOP
	Exempt from Organic Certification as defined by the NOP
	Not Applicable
	PP - See -

Certification in any of these categories is to assist with planning and will not automatically result in the application being considered in any initiatives made available for organic-related production. Applicants must specifically request to participate in an organic initiative. Note that the EQIP Organic Initiative has a lower payment limitation (\$20,000/year and \$80,000 over any 6-year period per person or legal entity) than payments made to a person or legal entity under General EQIP.

On the farm(s) identified above, the Applicant agrees to participate in the identified program if the offer is accepted by the NRCS. The undersigned person shall hereafter be referred to as the "Participant." The participant understands that starting a practice prior to contract approval causes the practice to be ineligible for program financial assistance. The participant will obtain the landowner's signature on the contract or provide written authorization to install structural or vegetative practices. The Participant agrees not to start any financially assisted practice or activity or engage the reimbursable services of a certified Technical Service Provider before a Contract is executed by CCC. The Participant may request, in writing, a waiver of this requirement for financially assisted practices by the NRCS State Conservationist certified Technical Service Provider before a Contract is executed by CCC. The Participant may request, in writing, a waiver of this requirement for financially assisted practices by the NRCS State Conservationist.

All participants that certify eligibility as a Limited Resource Farmer or Rancher, Beginning Farmer or Veteran Farmer or Rancher will provide all records necessary to justify their claim as requested by a NRCS representative. It is the responsibility of the Participant to provide accurate data to support all items addressed in this application at the request of NRCS. False certifications are subject to criminal and civil fraud statutes.

The Participant acknowledges that highly erodible land conservation/wetland conservation, adjusted gross income certifications, and member information for entities and joint operations are on file with the appropriate USDA Service Center Agency.

Each participant that is a non-individual is required to be registered in the CCR on SAM.gov before submitting this application and must provide a valid DUNS number on this application. Each applicable entity must continue to maintain an active registration with current information at all times during which it has a conservation program contract/agreement or an active application under consideration. NRCS may not enter into a conservation program contract/agreement with a non-individual until the all applicable DUNS and CCR requirements have been met. If a non-individual has not fully complied with these requirements by the time NRCS is ready to award the conservation program contract/agreement, NRCS may determine that the non-individual is not qualified to receive a conservation program contract/agreement and use that determination as a basis for making an award to another applicant.

basis for making an award to another applicant.			
11. ☐ Yes ☐ No I have received a copy of the applicable conservation program contract appendix.			
Applicant Signature	Date		

#### NONDISCRIMINATION STATEMENT

The U.S. Department of Agriculture (USDA) prohibits discrimination against its customers. If you believe you experienced discrimination when obtaining services from USDA, participating in a USDA program, or participating in a program that receives financial assistance from USDA, you may file a complaint with USDA. Information about how to file a discrimination complaint is available from the Office of the Assistant Secretary for Civil Rights. USDA prohibits discrimination in all its programs and activities on the basis of race, color, national origin, age, disability, and where applicable, sex (including gender identity and expression), marital status, familial status, parental status, religion, sexual orientation, political beliefs, genetic information, reprisal, or because all or part of an individual's income is derived from any public assistance program. (Not all prohibited bases apply to all programs.)

To file a complaint of discrimination, complete, sign, and mail a program discrimination complaint form, available at any USDA office location or online at https://www.ascr.usda.gov

USDA Office of the Assistant Secretary for Civil Rights 1400 Independence Avenue, S.W. Washington, DC 20250-9410 Or call toll free at (866) 632-9992 (voice) to obtain additional information, the appropriate office or to request documents. Individuals who are deaf, hard of hearing, or have speech disabilities may contact USDA through the Federal Relay service at (800) 877-8339 or (800) 845-6136 (in Spanish). USDA is an equal opportunity provider, employer, and lender.

Persons with disabilities who require alternative means for communication of program information (e.g., Braille, large print, audiotape, etc.) should contact USDA's TARGET Center at (202) 720-2600 (voice and TDD).

#### **PRIVACY ACT STATEMENT**

The following statements are made in accordance with the Privacy Act of 1974 (U.S.C. 522a). Furnishing this information is voluntary; however, failure to furnish correct, complete information will result in the withholding or withdrawal of such technical or financial assistance. The information may be furnished to other USDA agencies, the Internal Revenue Service, the Department of Justice, or other state or federal law enforcement agencies, or in response to orders of a court, magistrate, or administrative tribunal.

This information collection is exempted from the Paperwork Reduction Act under 16 U.S.C. 3801 note and 16 U.S.C. 3846.

#### **STEP 7: SUBMITTAL**

For RCPP only, submit application packet and GLWMS detailed report to the appropriate county USDA-NRCS office below.

For most questions (about conservation practices, program eligibility, conservation plan, EQIP application form and contracts) start with appropriate County DCbelow:

County	NRCS Field Office Location	NRCS District	Phone	Email
		Conservationist		
Bay	4044 S. 3-Mile	Solomon Andrews	989-686-0430	solomon.andrews@mi.usda.gov
	Bay City, MI 48706			
Clare	1501 N. State St.	David Lehnert	989-426-9621	david.lehnert@mi.usda.gov
	Gladwin, MI 48624			
Genesee	1525 N. Elms Rd.	Joe Woodruff	810-230-8766	joe.woodruff@mi.usda.gov
	Flint, MI 48532			
Gladwin	1501 N. State St.	David Lehnert	989-426-9621	david.lehnert@mi.usda.gov
	Gladwin, MI 48624			
Gratiot	301 Commerce Rd	Tina Tuller, Acting	989-875-3900	tina.tuller@mi.usda.gov
	Ithaca, MI 48847			
Huron	1460 S. Van Dyke	Michael Daskam	989-269-9549	michael.daskam@mi.usda.gov
	Bad Axe, MI 48413			
Isabella	5979 E. Broadway	Toni Pastotnik	989-772-9152	toni.pastotnik@mi.usda.gov
	Mt. Pleasant, MI 48858			
Lapeer	700 S. Main St., Ste. 120C	Kendrick Flowers	810-664-0895	kendrick.flowers@mi.usda.gov
	Lapeer, MI 48446			
Livingston	521 N. Okemos Rd.	Karry Trickey	517-676-4644	karry.trickey@mi.usda.gov
	Mason, MI 48854			
Mecosta	18260 Northland Dr.	Jennifer Taylor	231-796-2659	jennifer.taylor@mi.usda.gov
	Big Rapids, MI 49307			
Midland	954 Isabella Rd.	Boyd Byelich	989-835-1921	boyd.byelich@mi.usda.gov
	Midland, MI 48640			
Montcalm	77 S. State Rd.	Jeremy Sova	989-831-4212	jeremy.sova@mi.usda.gov
	Stanton, MI 48888			
Oakland	701 S. Main St., Ste. 120C	Kendrick Flowers	810-664-0895	kendrick.flowers@mi.usda.gov
	Lapeer, MI 48446			
Osceola	138 W. Upton, Ste. 2	Greg White	231-832-5341	greg.white@mi.usda.gov
	Reed City, MI 49677			
Saginaw	178 N. Graham Road	Ben Thelen	989-781-4070	ben.thelen@mi.usda.gov
- 0	Saginaw, MI 48609			
Sanilac	50 E. Miller Rd.	Josue Gandia-Rivera	810-648-2116	josue.gandia-rivera@mi.usda.gov
	Sandusky, MI 48471			
Shiawassee	1900 S. Morrice Road	Tina Tuller	989-723-8263	tina.tuller@mi.usda.gov
	Owosso, MI 48867			
Tuscola	1075 Cleaver Rd.	Carol Schadd	989-673-8174	caroline.schadd@mi.usda.gov
	Caro, MI 48723			

- 1. For questions on operating the Great Lakes Watershed Management System contact MSU-IWR or TNC:
  - a. Laura Young at <a href="mailto:youngla9@msu.edu">youngla9@msu.edu</a> or 517-353-8587
  - b. Glenn Oneil at oneilg@msu.edu
  - c. Ben Wickerham at benjamin.wickerham@tnc.org or 517-316-2286
- 2. For general **RCPP** questions contact MABA or TNC:
  - a. Tim Boring at tim@miagbiz.org or 517-336-0223
  - b. Mary Fales at mfales@tnc.org or 517-316-2278
- 3. For questions about **drainage water management (DWM) plans**, please contact an approved DWM technical service provider (TSP).
  - a. For the list of NRCS approved DWM TSPs in Michigan, please visit <a href="https://techreg.sc.egov.usda.gov/CustLocateTSP.aspx">https://techreg.sc.egov.usda.gov/CustLocateTSP.aspx</a>
- 4. For questions about the **Nitrogen Trading Program**, contact the Delta Institute:
  - a. Ryan Anderson at <a href="mailto:randerson@delta-institute.org">randerson@delta-institute.org</a> or 312-554-0900

## SAGINAW BAY WATERSHED CONSERVATION PARTNERSHIP

To access the Great Lakes Watershed Management System, go to: <a href="https://www.iwr.msu.edu/glwms">www.iwr.msu.edu/glwms</a>

For more information on RCPP and for additional RCPP resources, visit: http://nature.ly/saginawRCPP